# Your Hometown Week in Review . . . AUGUST 19, 2019



Sheridan | Noblesville | Cicero | Arcadia | Atlanta | Westfield | Carmel | Fishers



# Sheridan Super resigns after 2 years

#### The REPORTER

On Aug. 12, the Sheridan Community Schools Board of Education accepted Superintendent Doug Miller's voluntary resignation. Miller joined the district in July of 2017.

"On behalf of the board, I would like to express our appreciation to Doug for his contributions and service in his role with the district during his tenure and wish him all the best in his future endeavors," said Todd Roberts, President of the Board.

"We are confident the district's talented leadership team along with superintendents in our neighboring school districts will help guide the district during this time of transition."

A statement released by the school board said, "The district will be readying for a search for the position of superintendent and actively seek out the most qualified person, seeking to make student achievement a top priority to lead the district into the future.



Reporter file photo by Jeff Jellison

Dr. Doug Miller (left) resigned his position on Aug. 12 as Superintendent of Sheridan Community Schools. Miller is pictured with Sheridan Schools Board of Trustee members Alan Lyons (center) and Jim Hopkins.

# Heights, Sheriff's Office partner for increased school bus safety

#### The REPORTER

The Hamilton County Sheriff's Office and Hamilton Heights School Corporation are partnering with the Hamilton County Traffic Safety Partnership to promote school safety through increased education and enforcement of school bus stop arms.

The Stop Arm Violation Enforcement (SAVE) grant promotes a coordinated effort to improve compliance with school bus stop arms. The program is designed to encourage collaboration between law enforcement, school corporations, and school bus operators. Funded through a grant provided by the Indiana Criminal Justice Institute, deputies will work extra patrols following local school buses to ensure drivers comply with traffic laws around school buses and in school zones.

About 230 Indiana police agencies receive federal grants for highly visible traffic enforcement including speeding, aggressive driving and school bus stop arm violations.

The Indiana Criminal Justice Institute awarding approximately \$380,000 to 39 agencies for overtime school bus stop en- ed and the stop arm is extended, all motor- ers who illegally pass a stopped school bus forcement over the next two months. The Hamilton County Sheriff's Office received \$5,000 earmarked directly for school bus safety and also has funds available through the Traffic Safety Partnership to provide extra enforcement throughout the year. Deputies will follow school buses through morning and afternoon routes, working in close coordination with bus drivers and school officials. Upon arrival at schools, deputies may then work on increasing compliance with school speed zones and other safety issues in and around schools.



#### Deputies will follow school buses during the morning and afternoon routes. road and the red flashing lights are activat-

# HSE Board OKs negotiation for new Durbin Elementary site

#### **By LARRY LANNAN** LarryInFishers.com

The Hamilton Southeastern (HSE) school board has authorized Superintendent Allen Bourff to negotiate a recommended deal for the board to buy land

for a new Durbin Elementary School. The board voted 7-0 last Wednesday allowing the school administration to negotiate on the board's behalf.

The board was told at the previous meeting that extending utilities to the current Durbin



Bourff

location would cost at least \$5 million. Attorney David Day said Wednesday that local land owners would be involved along the utility extension route, with negotiations or

As a reminder to the public:

• If a school bus stops on a two-lane information.

ists are required to stop.

• When a school bus stops on a multilane roadway without a barrier and the red flashing lights are activated and the stop arm is extended, all motorists must stop.

• For a multi-lane road with either a grassy median or a raised concrete barrier, only vehicles behind the bus must stop when a school bus stops and the red flashing lights are activated and the stop arm is extended. Vehicles that are approaching from the opposite side (across the median) are not required to stop.

Visit in.gov/indot/3657.htm for more

can be charged with a Class A misdemeanor, punishable by up to one year in jail and a fine of up to \$5,000. If that action injures someone, the offense rises to a Level 6 felony, punishable by six months to two-and-a-half years in prison and a fine of up to \$10,000.

Recklessly passing a stopped bus and killing someone is a Level 5 felony, carrying a one- to six-year prison sentence and up to \$10,000 in fines. State legislators also gave courts the ability to suspend driving privileges for someone who violates the stop arm law. Driving privileges can be suspended for 90 days or for up to one year for repeat offenders.

condemnation proceedings, which would take time. Chief Financial Officer Mike Reuter said his financial analysis boils down to acquiring the 20 acres required for a new elementary building and holding onto the current Durbin property, with that land value likely to rise over time.

The board was told there are 228 more students in HSE Schools compared to this same time last school year, but the number is not yet final. Brooks School, New Britton, Sand Creek, Southeastern and Thorpe Creek Elementary schools are either at or over capacity. The building most over capacity is New Britton, by nearly 70 students. Bourff says that means the future of Durbin impacts the student population numbers for these schools.

# Mayor Fadness unveils Fishers budget proposals

### **By LARRY LANNAN**

LarryInFishers.com



Fishers or Fadness provided the first glimpses of his administration's

spending proposals for 2020 before the City Council Finance will be collected in 2020 from the Committee on Aug. 12.

one-year bond, which would be heading into the start of 2020. financed through a one-year-only

to pay for needed street repairs in some older neighborhoods.

Fadness is proposing a 2 percent increase in pay for May- city workers next year, while Scott increasing the city match for employee contributions to the city's retirement plan by \$500 a year per employee. The city is proposing no increase in the employee's share of health insurance premium costs in 2020.

The city projects \$2.2 million Wheel Tax on vehicles registered The mayor says the city tax to Fishers residents. The mayor rate should remain about the same also told the committee the Genas last year, unless council mem- eral Fund will have \$16.4 million bers decide to issue a short-term in the bank, as cash reserves,



Mayor Scott Fadness (center), along with Deputy Mayor Elliott Hultgren (left) and City Controller Lisa Bradford (right) review the 2020 budget with the City Council Finance Committee.

The Finance Committee hearing will be held by the City next year's city spending to be rate hike of 1 to 2 cents, in order plans more meetings as the bud- Council on the budget in Sep- held in October.

get details take shape. A public tember, with the final vote on

With authority to negotiate, Bourff told board members he may have a Durbin recommendation by the next board meeting on Aug. 28.

In other school board news from Wednesday's session:

• The school calendars for the coming school years (2020-21 and 2021-22) were discussed and the board spent time talking about the proposed 2020-21 calendar. It calls for the first day of school to be Wednesday, Aug. 5. There was a lively discussion on how that date could be moved back, but no consensus was reached. The calendars will be on the Aug. 28 board agenda for

See New Durbin Site ... Page A3

# Westfield receives honors for historic preservation efforts

#### The REPORTER

The City of Westfield was honored in February to have the downtown area placed on the National Register of Historic Places. The honor includes historical buildings along State Road 32, as well as the old Fire Station and businesses and residences on North Union and Penn Street.

Last Tuesday at the Indiana State Fair, the Division of Historic Preservation and Archaeology presented certificates for properties that were newly listed to the National Register at the ninth annual Department of Natural Resources Historic Preservation Awards Ceremony.

# Retired deputy charged with possession of child pornography

#### The REPORTER


Retired Hamilton County Sheriff's Department Deputy, David Wyler, 65, Carmel, has been charged with five counts of Possession of Child Pornography.

According to reports filed by Carmel of the IP addresses appeared to Police Department Detective John Piracs, the Hamilton County Child Exploitation Task Force received a CyberTipline report from the National Center For Missing and Exploited Children. The report indicated that on March 22 a person had uploaded two images of unclothed children to Pintercated the username was "davidwyler1954."

Pinterest also supplied investigators with several IP addresses that had been used to access the Pinterest account.

According to police, some geolocate to Hamilton County. According to Piracs, further investigation showed that there was David Wyler living on Goldfinch Drive in Carmel, and that his year of birth is 1954.

During an interview with police, Wy- transported to the Hamilton County Jail. est. Information provided by Pinterest indi- ler admitted to having multiple boards on Pinterest, and some of his boards were



Wyler

named Young Boys, Young Girls, Girls and Boys. Wyler told investigators that he had last viewed images of children with uncovered genitals within the last two weeks.

During a forensic examination of Wyler's phone, police found multiple images of nude prepubescent children.

Police reports indicate Wyler was arrested at his home and

A jury trial has been scheduled for Jan. 7, 2020.

News

# Happy 90<sup>th</sup> birthday to Sheridan's John Swisher



Reporter photo by Stu Clampitt

United Animal Health, Sheridan, was founded in 1956 as United Feeds by John B. Swisher. Mr. Swisher turned 90 years old last week and nearly 100 people attended the birthday lunch in his honor last Tuesday. United employs approximately 350 people, 90 of whom work in Sheridan facilities. Mr. Swisher has been an important part of the agriculture industry for over 60 years and has built a company on strong values and integrity. He has been called a community treasure. His birthday lunch was filled with laughter, stories shared by many employees whose lives were changed by Mr. Swisher, and a bit of poetry by the man of the hour. See more photos online at **ReadTheReporter.com**.



Photo provided by Dee Timi

The group activities at Revel Fitness are now a PrimeLife Enrichment fitness program. (From left) Revel Fitness Owner Cindy Schembre, PrimeLife Enrichment Executive Director Linda Handy and PrimeLife Enrichment Fitness Director Betsy Fowler.

# **PrimeLife Enrichment**, **Revel Fitness form new** partnership program

The REPORTER

to PLE," said Schembre. amenities. PLE's members PrimeLife Enrichment "This is a natural progres- will also benefit from Rev-

# **Coming soon: Blackhawk Commons**




are proud to announce that effective Aug. 15, Revel's group exercise classes are now a PLE fitness program.

Revel's founder, Cindy Schembre, will be retained by PLE as the lead staff person for the Revel program. Linda J. Handy, Executive Director of PLE, sees bringing the Revel program into the PLE fold as mutually beneficial to both parties.

'We are very excited about this development. Revel will bring new members and a stream of revenue

(PLE) and Revel Fitness sion for both Revel and PLE el's class offerings as they as we have such a large will have access to Revel's crossover of clients."

Handy and Schembre es. both agree that bringing the Revel program into PLE's Revel will continue to offitness program is a "winwin" proposition and will be largely seamless for current Revel participants who will now be able to take greater in the mornings and evenings advantage of PrimeLife's activity center, located at 1078 3rd Ave. SW, Carmel. The state-of-the-art facility includes a heated saltwater pool, workout equipment, a walking track and other



evening and weekend class-

As a PLE program, fer Zumba, LaBlast, Pound, Strong by Zumba, Turbo Kick Live and other fitness classes, seven days a week, Monday through Thursday, and in the mornings on Saturday and Sunday. According to Schembre, "Revel's mission has always been to create a community where people of all ages and fitness levels come together to learn to move their bodies in a way that brings happiness and health. Now, we can join our community with PLE's to create the perfect synergy for doing exactly that."

#### About PrimeLife Enrichment

Founded in 1977, Prime-Life Enrichment has provided services, programs and activities that enable Hamilton County residents age 50 and beyond to lead healthy, active and productive lives, and stay in their homes. For more information, contact Linda Handy or Cindy Schembre at (317) 815-7000.

Reporter photo by Stu Clampitt

The former Adams Township School, 509 E. 4th St., Sheridan, is being turned into affordable apartments. The \$7.2 million Blackhawk Commons project is scheduled to be completed by the end of this year. Thanks to HAND Incorporated, invitation-only hard hat tours were provided Friday afternoon. The Reporter's tour group included (front row, from left) Isaac and Lucas Daly, and (back row, from left) HAND Board Member Cory Daly, Cinnaire Vice President Keith Broadnax, TLF Engineers Owner Mark Fisk and HAND Board Member Brittany Heidenreich. See more at ReadTheReporter.com.

# "Intensive" investigation leads to arrest of serial burglar

#### **By LARRY LANNAN** LarryInFishers.com

Fishers Police announced an arrest on Aug. 12 of an Indianapolis man charged with a number of residential burglaries around the Indy metro area, including apartment complexes in Fishers.

Sattore Cooper, 36, is

Jail facing felony burglary and theft charges. He also has outstanding warrants for burglary and being habitual offender charges.

Police describe "intensive months of long

investigation" leading to for their assistance in the

hended on Aug. 7 without incident, according to the news release from Fishers Police.

Authorities in Fishers expressed their appreciation to Carmel and Indianapolis police

# Cooper

in the Hamilton County this arrest. He was appre- probe leading to this arrest.

# Carmel, Fishers safest cities to raise kids

### The REPORTER

has Safewise.com named Carmel the safest city in the country to raise children. Fishers is close behind in the fourth spot.

97.13, thanks to a violent percent. crime rate of 0.18 per 1,000



people, a property crime 92,300 inhabitants, enjoys rate of 7.47 per 1,000 peo- a SafeWise Safety Score of ple and a sex offender rate 95.46. of 1.3 per 10,000 people.

Report names Carmel High With a population of just School as the fourth best over 93,000, Carmel enjoys high school in Indiana with a SafeWise Safety Score of a graduation rate of 97.9

Regarding safety in general, SafeWise lists Carmel as the 39th safest city in the United States.

As the only other city in Indiana to be included on a list of the safest cities to raise children. Fishers, with approximately

Fishers's violent crime U.S. News and World rate is 0.47 per 1,000 people, the property crime rate in 9.26 per 1,000 people and the sex offender rate is 3 per 10,000 people. The graduation rate is 97.5 percent

To read more about the safest cities to raise children, visit safewise.com/ blog/safest-cities-to-raisea-child

For more information about SafeWise, visit safewise.com.

### Hey Grandpa - Bring your Grandkids! Model Railroading Teaches Science-Technology-Engineering-Art-Math

Saturdays & Sundays 10am to 3pm Mr. Muffin's Trains The Café opens at 9am Atlanta, IN Come visit us in Atlanta, Indiana Lots of trains — Operating Layout — It's FREE to visit — Delicious Food in the Café

*Obituaries* 

# Our family has been serving Hamilton County since 1953

1685 Westfield Road, Noblesville 1150 Logan Street, Noblesville 12010 Allisonville Road, Fishers

317-773-2584

The professional service you want - with the personal service you need

### Judith Elaine (DeVaney) Fuller October 11, 1946 - August 2, 2019

Judith Elaine (DeVaney) Fuller, 72, Noblesville, passed

away on Friday, August 2, 2019 at St. Vincent Hospital in Indianapolis. She was born on October 11, 1946 to Glenn DeVaney and Betty Morris in Noblesville.

Randall

oberts

Funeral Homes

Judy was born and raised in Noblesville. She worked at the Tee Pee in her younger years and was a homemaker. Judy loved her family and enjoyed being a grandmother and great-grandmother.

Judy is survived by her husband, David Fuller; daughters, Stephanie (John) French, Jean Thompson and Candace (Doug) Cline; brothers, Chuck, Bill and Steve Morris; grandchildren, Brittany, Christopher, Deanna, Eric, Amanda and Alyssa; great-grandchildren, Elizabeth, Emerson, Leo and Alaina; and several nieces and nephews.

In addition to her parents, Judy was preceded in death by her brother, Jim Morris; sister and brother-in-law, Jane and Gene Pryor; great-grandmother, Gladys McNally; and grandson, Matthew.

A Celebration of Life was held on Friday, August 16, 2019 at the Noblesville Community Center, 372 S. 8th St., Noblesville.

Condolences: randallroberts.com

### Melinda Joy Lockridge February 8, 1982 – August 9, 2019

Melinda Joy Lockridge, 37, Noblesville, passed away on



Friday, August 9, 2019 at Community Hospital North in Indianapolis. She was born on February 8, 1982 in Noblesville. Mindy worked as a billing coordinator for Dr. Wesley and the American Health Network. She was a hard worker who was very dependable and took care of her family. A cat lover, Mindy loved

to shop, loved shoes and purses, and was very generous. She participated in the Susan G. Komen Race for the Cure.

Mindy is survived by her mother, Deborah Raison Lockridge; siblings, Tammy (Robert) Chryssikos, Donald Lockridge, Melissa (Ryan) Lockridge and Loretta Lockridge; family friend, Joe McMannis; niece, Chloe Sells; aunts, Jacquie Brower, Victoria Schirmer and Nancy Ordenana; as well as several cousins and friends who will miss her dearly.

She was preceded in death by her grandmother, Josephine Lacey; uncle, Tommy Raison; and cousin, Deeaun Jackson.

Services were held on Friday, August 16, 2019 at Randall & Roberts Funeral Home, 1150 Logan St., Noblesville, with visitation prior to the time of service. Burial will

### Julie Ann Wilson May 16, 1961 - August 11, 2019

Julie Ann Wilson, 58, Fairmount, passed away on Sun-day, August 11, 2019 at her home. She

was born on May 16, 1961 to Roy and Alice (Manifold) Cox in Madison County

Julie worked as a real estate senior loan officer. She enjoyed traveling, going on cruises, and riding with her husband on their Harley. Julie was an avid reader and seamstress who also loved shopping. She was a loving fos-

ter parent and also loved her dogs.

Julie is survived by her husband, James C. Wilson; daughters, Tiffany Circle (Chuck) Circle and Stephanie Wilson (Trent Morris); two foster sons; six grandchildren, Makayla, Seth, Alex, Silas, Zoey and Emma; sister, Tammy Rogers; and several nieces, nephews and cousins.

In addition to her parents, she was preceded in death by her half-brother, Jim Cox.

Services were held on Sunday, August 18, 2019 at Randall & Roberts Funeral Home, 1150 Logan St., Noblesville, with visitation from 1 p.m. to the time of service.

Memorial contributions may be made to Randall & Roberts Funeral Home to help the family with funeral expenses.

Condolences: randallroberts.com

### Brandon Yerardini Gonzalez Bailon October 31, 1995 - August 13, 2019

Brandon Yerardini Gonzalez Bailon, 23, Sheridan,

passed away unexpectedly on Tuesday August 13, 2019. He was born on October 31, 1995 to Gerardo Gonzalez and Araceli Gonzalez in Cuernavaca, Mexico.

Brandon worked in the printing facility for a newspaper. He loved to play soccer. Brandon had a great sense of humor, and was a very generous and selfless person.

He is survived by his father, Gerardo Gonzalez; mother, Araceli (Bill) Brown; sisters, Karla Gonzalez and Ashlee Brown; and several aunts, uncles and grandparents.

Services were held on Friday, August 16, 2019 at Circle of Hope Wesleyan Church, 396 Park St., Noblesville. Visitation was held prior to the time of service at the church. Burial followed at Hamilton Memorial Park Cemetery in Westfield

New Durbin Site

Condolences: randallroberts.com

## James W. "Jim" Hillock December 29, 1929 - August 11, 2019

James W. "Jim" Hillock, 89, Kokomo, passed away at



11:37 p.m. Sunday, August 11, 2019 at his home in Kokomo. Jim was born December 29, 1929 in Sheridan to James Lowell and Goldie C. (Dell) Hillock. He married Shirley Scolding on February 13, 1954 in England. She preceded him in death on January 31, 2004.

Jim retired from the United States Air Force in 1974. After retirement from the Air Force he continued to work for Civil Service for several years. He enjoyed traveling with his wife Shirley and spending time with

the Men's huddle in Kokomo.

Surviving family include his daughters, Shelia A. Smith, Kokomo, P. Elaine Hillock, Albuquerque, N.M., and Stephanie (Bobby) Baldwin, Galveston; grandchildren, Natasha (Michael) Miller, Littleton, Colo., Zazza C. (Bart) Wenz, Phoenix, Ariz., Falisha C. (Ryan) Plake, Albuquerque, N.M., Brandy Lee Smith, Amarillo, Texas, Chadwick W. (Donna) Smith, Americus, Ga., Chayce L. (Amy) Baldwin, Westfield, Caylob W. (Christina) Baldwin, Kokomo, Cyaleigha L. (Drew) Bolding, Kokomo, and Cheyannah L. (Justin) Anderson, Galveston; great-grandchildren, Chance, Nichole, Ashley, Steven, Jade, Tylor, Winston, Vasa, Caden, Sydney, Greyson, Macie, Jax, Brooks, Kali, Kaiden James, Quinn, Cohen, Everett and Maverik; and one great-great-grandson on the way, Tripp.

He is preceded in death by his parents, wife Shirley, two brothers, two sisters and one great-grandchild Ashley.

A celebration of Jim's life was held on Thursday, August 15 at Murray Weaver Funeral Home in Galveston with Pastor Charles Riley officiating. Visitation was held at the funeral home prior to services.

In lieu of flowers, memorial contributions can be made to Wounded Warriors Project, P.O. Box 758516, Topeka, KS 66675-8516.

Murray Weaver Funeral Home in Galveston has been entrusted with arrangements. You may leave condolences at murrayweaverfuneralhome.com.

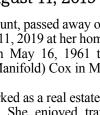
### Barbara J. Smith June 29, 1929 - August 12, 2019

Barbara J. Smith, 90, Westfield, passed away on Mon-



day, August 12, 2019 at her home in Sanders Glen. She was born on June 29, 1929 to Ivan and Nellie (West) Lisby in Fillmore, Ind.

Barbara married William Smith in 1948 and was the owner of Snip &



followed at Riverside Cemetery in Noblesville. Condolences: randallroberts.com

# Business reports breach of Carmel Clay student data

Carmel Clay Schools has told families an online assessment system used by the public school district the names and birthdays of some students.

Pearson Clinical Assessment reported the breach.

The message said, in part, "The student data included student first and last names, and in some instances, date of birth. No grade or assessment information was affected by this incident. We are contacting you because Pearson Clinical Assessment identified your student's information as one of those

WISH-TV | wishtv.com impacted by the breach. This incident was not a breach ministration is researching on the CCS (Carmel Clay Schools) data system."

A district spokeswomwas breached, releasing an told News 8 by email, "We don't have anything else to add. This was a breach of the Pearson online assessment and we are notifying families that have been impacted."

> The message to families also said Pearson has no evidence that any information was misused. The company is offering one-year enrollment in a system to monitor identity detection and provide any resolution of ID theft.

approval. You can review the consent agenda, normally a proposed 2020-21 school calendar at bit.ly/2KDpdiu. The proposed 2021-22 draft calendar can be found at bit.ly/2MiGZtp.

• Dr. Bourff says the adthe possibility of having later start times for high school students. He plans on having discussions with high school students and will bring this before the board at a later date.

• Dr. Bourff announced plans to establish a Purdue Polytechnic High School at the Hub and Spoke facility now under construction near 106th Street and Interstate 69. Bourfff says this program is consistent with HSE Schools' HSE21 concept.

• Board member Amanda Shera voted "no" on the

routine item at each board meeting. She said after the meeting that her vote related to objections she had over the custodial contract.

• Stephanie Madison was introduced to the board as the new Director of Business for HSE Schools. She replaces Cecilie Nunn, who will take over the CFO duties for the retiring Mike Reuter beginning in 2020. Madison previously worked for the Charles A. Beard School Corporation in Trafalgar, Ind.

• This meeting began at 4:30 p.m., the only instance where this reporter has attended a board session at that hour. The earlier start time allowed board members to attend parent-teacher night activities at their respective children's schools.

from Page A1

Swirl Beauty Shop, which she ran out of her home. She was a member of Noblesville First United Methodist Church and a former member with her husband

of the Elks and VFW. Barbara was very service-oriented and was a hospital volunteer in Lafayette and Noblesville, delivered Meals on Wheels and loved sewing, making tote bags for folks with walkers at Sanders Glen. She enjoyed her volunteer work and enjoyed playing euchre.

Barbara is survived by her children, Larry I. Smith (wife, Nancy, deceased), Ronald Smith (Bonnie), Thomas Smith, Linda Bevins Hinshaw (Steve) and Bruce Smith (Andrea); nine grandchildren; and 13 great-grandchildren.

In addition to her parents, she was preceded in death by her husband, William R. Smith, on May 17, 2011; and her brother, Don Lisby.

A memorial service was held on Sunday, August 18, 2019 at Sander's Glen, 334 S. Cherry St., Westfield. Randall & Roberts Funeral Homes has been entrusted with Barbara's care.

Condolences: randallroberts.com



#### Call Peggy 7-439-3258 or Jen 317-695-6032 3



Adorable 2 story with 4 BR, 2.5 BA in Country Lake Estates - No HOA. New windows, fresh paint, updated bathrooms, new carpet upstairs and all appliances stay. This home will not disappoint! BLC# 21652801

#### 6893 Willow Pond Drive **Noblesville • \$294,900**



Low-maintenance living in an impeccably maintained ranch. 3 BR, 2 BA, plus office/den. Many upgrades, plus new roof, gutters and gutter guards 2018, newer A/V, water heater,dishwasher and r/o under kitchen sink. BLC# 21647457







Nature all around this 3 BR, 2 BA ranch on 3.74 acres, beautifully remodeled w/gorgeous hardwood floors, all appliances stay, over sized garage & mini barn. BLC# 21650531

Peggy

F.C. TUCKER COMPANY, INC.

REALTORS

### Views & News

### Week of Aug. 19, 2019

# The kindness of "no"

Toby Mac said it well: "You can be a good person with a kind heart and still say no."

A4

After many years of being boxed into a corner of discomfort, I have learned several ways to

excuse myself from wonderful opportunities to serve many people thought I had a others. And that does not make me a bad person.

I used to be one of those people who could not say "no" to every committee chairperson and volunteer recruiter. I found myself dreading so many good things. I was over involved and under resourced. It became easier to say no when I became exhausted, feeling like a wrung out wash rag.

I always felt complimented when someone said, I said it more and more. "Oh, you would be perfect for this job ... as a volunteer." I grabbed it hook, line all too well.

Ep-

Jeffrey

stein, the billion-

aire who was ac-

cused of abusing

and



From the Heart

of me?

Doesn't scripare given certain gifts and we should use them?

The trouble was that so certain gift that they needed me to use ... for them ... in their way ... for their good cause.

needs were for the good of others but led to my physical, emotional and mental exhaustion.

I was tired. I just wanted to do the right thing for everyone ... but me. Would I look selfish or uncaring?

Finally I said "no." And Some people were not happy with me.

and sinker. They knew me happiness. I became a happier, healthier person. I How could I say no to could do more when I did the heart. The heart can say these opportunities that less? Huh? I was able to ... no.

Fundraiser set for next month to

would help oth- choose what I really felt I ers? Did saying needed to do. I enjoyed it "no" make me more and did a much better any less of a good job. I no longer felt obligatperson? Would ed to always say "yes." I others think less became more selective with my yes.

I would thank them and ture say that we tell them that I felt complimented for them asking me. Then I would say, "I just feel that I cannot do what you need me to do." No arguing or convincing could break down my decision.

My no meant no.

The guilt that others heaped upon me slowly The causes and the began to dissolve. I felt less controlled and more free. Others were given the chance to serve. I was given the chance to rest and find my true callings.

At times, I still find myself saying yes when I should say no, but I've gotten better.

I remind myself that both charity and mercy and kindness need to be shown I began to own my own to myself. You can't pour from an empty cup.

Kindness comes from



Photo provided

The kids from Sheridan CrossRoads Student Center are inviting you to dinner on them from 5:30 to 6:30 p.m. every Wednesday. Stop by 305 S. Main St.

# Sheridan CrossRoads is saving you a seat

#### **By STU CLAMPITT** ReadTheReporter.com

such thing as a free lunch, vest in themselves and their every Wednesday in Sheridan there really is a free dinner.

At 5:30 p.m. on Wednesdays, you can come enjoy a meal prepared and served by local kids at Sheridan Cross-Roads Student Center, 305 S. Main St. It is an opportunity for you to enjoy not only the meal, the knowledge that just by showing up you are helping local youth find positive ways to spend their time and give back to the future.' their community.

Chris Brooks, CrossRoads fact that is it truly free to café was created for three anyone in the community,

people eating together is priceless," Brooks said. "I'm hoping to bring back

other and helps each other." 3. To provide opportuni-

While there may be no ties for young people to inhometown.

"Our café provides a wonderful opportunity for our students," Brooks told The Reporter. "The kitchen is completely run by students under our teen head chef Robert Bowen, who aspires to one day run his own restaurant. Our café teaches students how to cook, clean and create meals. All these skills teach responsibility as well valuable job skills for

One thing that sets According to Pastor CrossRoads apart is the young or old.

"Most community dinners are self-serve walk wrong with that. But is has Roads every Wednesday been my experience people feel burdened when free

hood that looks out for each the invitation. One of our biggest goals at crossroads to not fall into the 'traditional' model that has been failing for years."

> CrossRoads also sets itself apart by treating anyone who comes to the Wednesday café like a guest.

> 'Our guests come in and sit down like they would at any commercial restaurant," Brooks explained. "Our students take their orders and serve them as well as offering free refills on food and drink. Prayer over the table is always offered by our student servers. In a world that seems to focus on lazy kids, ours have proven just the opposite. They are so eager to be involved. Not only do our students run the café. But they do so many other service projects for our community from lawn work to moving furniture for peo-

> You can come to Crossfrom 5:30 to 6:30 p.m. to show these local kids you appreciate all they do.

book on his story. tors want to find out more about what happened, but

such victims.



for years. According Journal of Pediatric Nursing, new research details

the process that human traffickers Not only do investiga- use to force a psychological

bond on their child victims. the healing process is not victims from 1990 to 2017 over for the victims in this and found that victims of human trafficking will see disruptions in their social and emotional development. Some conditions that through active recovery, And often the road for res- are often seen include de- compassionate relief and pression, anxiety, substance the hope of restoration. abuse, self-destructive be- Some of their programs in-Young boys and girls havior, chronic stress and clude trauma counseling, ho are victims of human more. These victims have emergency housing refer-

deal with the psy- relationships, obtaining an chological scars education or keeping employment.

ing Indiana victims.

This study looked at is helping these become whole again after surviving their abusers.

profit that serves victims of sex trafficking in Indiana

# help victims of human trafficking trafficking often a hard time maintaining

In the state of Indiana to the May-June including Hamilton Coun-2019 issue of the ty - young people have become victims of human trafficking. Since 2007, there have been over 1,700 calls to the National Human Trafficking Hotline regard-

One local organization

Restored, Inc. is a non-

purposes.

1. To serve the community.

2. To help recreate the through lines and ask for a idea of community. "The 'free will' offering," Brooks ple who need help." fellowship that comes with said. "There is nothing the old-school neighbor- will donation is attached to

Masters tournament raffle tickets still available . . .

"Dancing With Our Stars" will benefit Meals on Wheels

trafficking young women and girls for decades, died on Aug. 10. And

his death doesn't really close the

case. These victims of human trafficking will not get to see Epstein face his accusers in a court of law. toration is a long one for





#### HAMILTON COUNTY REPORTER USPS 22200 | Volume 2019, Issue 8.19

#### **Contact Information**

Public Notices

PublicNotices@ReadTheReporter.com

765-365-2316

Web Address

www.ReadTheReporter.com

**Subscription Inquiries** 

Subscribe@ReadTheReporter.com

**Mailing Address** 

PO Box 190

Westfield, IN 46074

Phone 317-408-5548 Email

News@ReadTheReporter.com

**Publisher Jeff Jellison** HamiltonCoNorthReporter@hotmail.com 317-408-5548

> Sports Editor Richie Hall Rhall1977@gmail.com Twitter: @Richie\_Hall

Hamilton County Reporter is published weekly except the weeks of Thanksgivng and Christmas by Hamilton County Reporter Newspaper LLC, 1720 S. 10th Street, Noblesville, IN 46060-3835. Periodicals postage paid at Nobelsville, Ind. POSTMASTER: Send address changes to: Hamilton County Reporter, 1720 S. 10th St., Noblesville, IN 46060

rals, legal services, food/ clothing and medical help.

I've personally visited Restored's office in Indianapolis and they do great work.

For the second year in a row, I've decided to host a fundraiser for Restored Inc. at Donatello's Italian Restaurant in Carmel.

The event will be from 6 to 8:30 p.m. on Tuesday. Sept. 17. Guests will sample seven different wines while enjoying assorted heavy appetizers. There will also be a silent auction where guests can bid on items to raise funds for Restored, Inc.

Cost is \$55 per person, not including tax/tip. All tickets include a donation made to Restored, Inc.

Reservations can be made in person, over the phone at (317) 564-4790 or online at restoreddonatellos.eventbrite.com.

Adam Aasen is а co-owner of Donatello's Italian Restaurant and a former journalist who lives in Carmel. His column "Carmel Convo" will appear periodically in The closer to that title. Reporter.

#### The REPORTER

bassy Suites by Hilton in Motz. Noblesville.

This year's event will lebrities" include: also feature a drawing for two tickets to the 2020 er of Shelly Walters Realty Masters Golf Tournament. A limited number of raf-250 available tickets. Visit Bank bit.ly/2MIRGeK to purget them directly from any of the Meals on Wheels board members.

This business-casual event features local professional dancers paired with some of Hamilton County's most recognizable residents competing for the ultimate prize of being titled "Dancing With Our Stars Champions 2019." Audience members can also get into the action and vote for their favorite dancer or dancers to win the night's People's Choice Award. Each vote assists in bringing dancers

Professional

#### The sixth annual Danc- Shook, Adam Trogdlen, ing With Our Stars present- Ed Godby-Schwab, Xavied by St. Vincent/Ascension er Medina, Natasha Cox, Banking Professional, Citi-Health is set for 6 to 9 p.m. Monica Lung, Yulia Shook, zens State Bank Thursday, Sept. 5 at the Em- Diana Miller and Kristen

include: Rob Jenkins, Scott

Hamilton County "ce-

 Shelly Walters – Own-Group

• Dana Hess – Bankfle tickets remain from ing Professional, Lake City

• Tiffany Friend – Dichase tickets. You can also rector of Business Development & Recruitment, Senior1Care/Legacy CNA Training

> • Lynda Goeke – Owner of Goeke Group, LLC.

> • Kaitlyn Marquell -Independent Hairstylist at Wild Horses Salon

> • Dr. Robert Paul – Plastic and Reconstructive Surgeon, St. Vincent Hospital

• Chris Owens - Communications & Global Weekend Experience Director, White River Christian Church

• Bharat Patel Co-Founder, Chairman and dancers Management Corp.

• Travis Webb - Owner of Nicole Bryan Salon

• Romhaad Davis -

For more information contact Meals on Wheels at (317) 776-7159.

#### About Meals on Wheels of Hamilton County

Established in 1975. Meals on Wheels of Hamilton County supports individuals who are elderly, disabled and homebound by delivering nutritious meals, reducing hunger, improving health and promoting independence. Meals are prepared in state-approved healthcare facilities and designed by a certified registered dietitian under a physician's prescribed supervision according to the client's specific dietary needs. Nearly 200 meals are delivered daily by volunteers to enable our clients remain independently living within the community in their own homes for as long as possible. For more information on receiving services or to volunteer, CEO, Sun Development & contact Meals on Wheels at (317) 776-7159.

# Fishers Police rollout new crime-reporting app

#### **By LARRY LANNAN** LarryInFishers.com

When I asked Fishers Police Chief Ed Gebhart about the CrimeWatch phone app in a recent podcast interview, the chief said there will be a new system in place soon called Relay. Gebhart's department announced the rollout of the Relay system last Thursday afternoon.

Relay is described as a community engagement and crime prevention app, in a police department news release. It has the same features residents have used to

submit issues. More than efficiently.' 6,000 Fishers residents use the app to report non-emergency crimes to the Fishers Police Department. Relay is free to download via the Apple App and Google Play stores

remarked Fishers Police stores.

report hundreds of incidents Chief Ed Gebhart. "These in Fishers with Crime- investments are already pay-Watch, but now includes a ing off as our officers in the crime and suspicious activity streamlined user interface, field receive timely detailed and improved feedback and information that allow them updates to residents who to investigate matters more

The relaunch of the app comes on the heels of last month's announcement by Fishers Police Department and HSE Schools for a new app-based tips program which replaced the former "The Fishers Police De- Text-a-Tip program. Resipartment continues to make dents can access the Fishers investments in technology to PD Crime Tips app via the better serve our residents," Apple App and Google Play

Fishers residents now have several ways to report directly to the Fishers Police Department:

1. Call or text 9-1-1 for all emergencies

2. Relay all non-emergency crimes and suspicious activity via the Relay app (former Fishers CrimeWatch app)

3. General crime tips or tips on criminal or disruptive behavior at HSE Schools can be submitted through the Fishers PD Crime Tips app.

For more information, visit relayapp.com.

## News & Public Notices



Photo provided NOTICE TO TAXPAYERS OF HAMILTON COUNTY Notice is hereby given that the Hamilton County Council of Hamilton Westfield Student Impact Executive Director Danyele Esterhaus (center) accepts a \$1,000 check from County, Indiana will hold a Public Hearing, on September 4, 2019, for 2020 Budgets for Hamilton County, Hamilton County Solid Waste and Hamilton County Airport Authority at 7:00 p.m. in the Commissioners Courtroom at One Hamilton County Square, Noblesville, Indiana. Community First Bank for the organization's Capital Campaign. The funds were raised during the "Make A Splash" event which brought local leaders together, including Mayor Andy Cook and Westfield High School Head Football Coach Jake Gilbert, who were participants in the event's dunk tank. Notice is hereby given that the Hamilton County Council of Hamilton County, Indiana will meet on September 4, 2019 in Regular Session at 7:05

naterials link

RL2574

Sarah Reed, Secretary

Noblesville Board of Zoning Appeals

**Community First Bank donates \$1K to Student Impact of Westfield** 

#### The REPORTER

of Indiana is pleased to present a donation to Student rent facility. Impact of Westfield to go \$25,000 Capital Campaign.

Student Impact is a Westfield-based organization that serves fifth through 12<sup>th</sup> grade students in the Westfield school system. The organization provides a safe place for stuout with friends, work on homework, and build relationships. The staff help mentor, guide and mold

Community First Bank at-will donations. towards the organization's raised funds during a recent the new Oak Ridge Branch munities and show our suplocation at 707 E. State Road 32 in Westfield.

The "Make A Splash" event brought in local celebrities such as Mayor First Bank of Indiana. "We Andy Cook and Westfield believe in the work that they dents where they can hang High School head football are doing in our younger coach Jake Gilbert, who generations and we want to were participants in the do our part and help drive dunk tank. Balls could be purchased at a rate of one the young men and women for \$1 or six for \$5 with all ple find that our company Housing Lender.

to be responsible, giving proceeds benefiting Stu- name and slogan is not just Community First Bank adults. Around 120 students dent Impact. There were a slick marketing phrase but a week are served at the cur- also free games and food what we're truly about. This and beverages available for

> "It's so important to us community event put on at to be involved in our comport for great organizations like Student Impact," said Stephanie Beck, Marketing Manager of Community that mission forward into the future. We hope peo-

event is only the beginning of the work we hope to do in the Hamilton County community!"

#### About Community First **Bank of Indiana**

Community First Bank of Indiana was chartered in 2003 in Kokomo, where there are currently three branches, along with two branches in Westfield, and one branch in Noblesville. Additional information can be found at cfbindiana. com. Member FDIC, Equal

County Square, Noblesville, Indiana. Purpose of the regular meeting is for consideration of transfer of funds, amend 2018 form 144, reduction of funds and to consider the following additional appropriations in excess of the budget for the current year. The Council will hold a public hearing concerning the additional appropriations. Any person having concerning meeting additional appropriations shall be heard at the public hearing. 0101 1000 General 1000 Series 1,465.00 3.502.500 10 10 *Ri* 

p.m.; or immediately following the 2020 Budget Public Hearing, in the Commissioners Courtroom at their regular meeting place at One Hamilton

	JUOU BUILS	5,502,500
025 HCAA Capital Fund	4000 Series	200,000
053 Household Hazardous Waste	4000 Series	68,000
RL2571		8/19/2019

NOTICE TO PROPERTY OWNERS OF PUBLIC HEARING Board of Zoning Appeals City of Noblesville, Indiana This notice is to inform you of a Public Hearing that will be held by the Noblesville Board of Zoning Appeals on the 9th day of September, 2019. This earing, to discuss application **BZNA-0098-2019**, **BZNA-0099-2019**, will egin at 6:00 p.m. in the Common Council Chambers, Noblesville City Hall at 16 South 10th Street. The application submitted by Devin Riley requests that approval be granted to a Variance of Use and Variance of Development Standards applications pursuant to UDO §9.B.4.O.2.b to permit goats and chickens on a residentially platted lot outside of the city limits that is less than 5 acres kept in a structure without soundproofing and air conditioning located less than 75 feet

from the property line on the property **located at 14602 Scarborough Lane**. Written suggestions or objections relative to the application above may be filed with the Department of Planning and Development, at or before such meeting, and will be heard by the Noblesville Board of Zoning Appeals.

interested persons desiring to present their views, either in writing or verbally, will have an opportunity to be heard at the above-mentioned time and place. This hearing may be continued from time to time as found necessary by the Noblesville Board of Zoning Appeals. A copy of the proposal is on file in the Department of Planning and Development at 16 South 10th Street, Suite 150 and

hay be reviewed during regular office hours: 8:00 a.m. to 4:30 p.m. A copy of the file may also be viewed on the Department of Planning website, http://www.

ityofnoblesville.org/planning, by clicking the Boards & Committees button, clicking the icon on the map relating to this location and selecting the application

#### PUBLIC NOTICE

Please be advised that the Westfield-Washington Township Advisory Plan Commission will meet at 7:00 p.m., Tuesday, September 3, 2019, at Westfield City Hall, 130 Penn Street, Westfield, Indiana, for the purposes of holding a oublic hearing and reviewing and acting on the following petitions: • 1908-PUD-23; Alpha Tau PUD; 510 E. State Road 32; Alpha Tau

Enterprises, LLC by Costs, Henke & Wheeler, P.C. requests to rezone approximately 8.42 acres +/- from the EI:Enclosed Industrial District to the

approximately 8.42 acres +)- from the Effenciosed industrial District to the Alpha Tau PUD District • 1907-ODP-11 & 1907-SPP-11; Alpha Tau Park, Lots 1-3; 510 E. State Road 32; Alpha Tau Enterprises, LLC by Coots, Henke & Wheeler requests Overall Development Plan and Primary Plat review of three (3) Lots on approximately 8.42 acres +/- in the (pending) Alpha Tau PUD District. • 1909-ODP-14 & 1909-SPP-14; Meijer Westfield Subdivision; 17145 Spring

Mill Road; Meijer Stores LP by Woolpert, Inc. requests Overall Develop Plan and Primary Plat review of 4 Lots on 33.35 acres +/- in the Maple Knoll • 1909-ODP-15 & 1909-SPP-15; Lancaster; West and adjacent to Spring Mill

Road, North and adjacent to 186th Street; Lancaster Developer, LLC by Nelson & Frankenberger requests a Primary Plat and Overall Development Plan review

 Inductors on approximately 45 acres +/- in the Lancaster PUD District.
 1909-ODP-16 & 1909-SPP-16; Wheeler Landing - Section 2; Northwest corner of Wheeler Road and SR 32; Wheeler Landing I LLC by Wheeler Farms, LC requests Overall Development Plan and Primary Plat review of 7 Lots on 25.22 acres +/- in the Wheeler Landing PUD District.
 1909-PUD-24; 181st Street PUD, Amendment V; SW Corner of East 181st

Street and Sun Park Drive; CH Group, LLC by Church Church Hitle + Antrim equests an amendment to the 181st Street PUD District to permit limited outdoo character Exhibits.

• 1909-PUD-25; Cedarbrook Commons PUD; NW Corner of Spring Mill Road and 186th Street; Craigielea Enterprises, LLC by William Tres Development requests a change of zoning for approximately 16 acres +/- from the AG-SF1: Agriculture/Single-Family Rural District to the Cedarbrook Commons PUD District. • 1909-PUD-26; Wrights Property Group at Grand Park PUD; 200 W. 186th

Street; Wrights Property Group by Hamilton Designs, LLC requests a change of zoning for approximately 4 acres +/- from the AG-SF1: Agriculture / Single-

 amily Rural District to the Wrights Property Group at Grand Park PUD District.
 1909-PUD-27; Wheeler Landing PUD Amendment; NW Corner of Wheeler Road and SR 32; Wheeler Landing I LLC requests an amendment to the State Highway 32 Overlay District Standards and the Architectural Standards of the

Wheeler Landing PUD District. • 1909-PUD-28; Union Square at Grand Junction PUD; Southwest corner of SR 32 and Union Street; Old Town Companies, LLC by Nelson & Frankenberger requests a change of zoning for approximately 4 acres +/- from the MF1; Multi-Family Low Density District and LB-H: Local Business / Historical District to the Union Square at Grand Junction PUD District.

 1909-PUD-29; Poplar Street Townhoms PUD; West side of Poplar Street, between Jersey Street and Park Street; Estridge Homes by 11th Street Development requests a change of zoning for approximately 1.26 acres +/- in the MF-1: Multifamily Low Density Residential District to the Poplar Street Townhomes PUD District. • 1909-PUD-30; Springmill Pointe PUD; SW Corner of State Road 32 and

Austrian Pine Way; Westfield Investment Co. LP by Nelson & Frankenberger, LLC requests a change of zoning for approximately 8.55 acres +/- from the

# Soil and Water has native trees for sale

#### The REPORTER

on a hot summer day, a compact street tree near the sidewalk, or a shrub to provide screening or wildlife habitat? With 39 different species available, the Hamilton County Soil and Water **Conservation District native** tree sale has the perfect tree or shrub for your property.

All offerings are \$28 each and will arrive in quired and are due Sept. species and growing conthree-gallon containers and 30. Trees can be picked up ditions, as well as online be approximately 3 to 5 feet from noon to 6 p.m. on Fri-ordering, are available at tall at delivery. A five-gal- day, Oct. 4 at the Hamilton hamiltonswcd.org. lon Arborvitae is available County 4-H Fairgrounds for \$45. Pre-orders are re- Llama Barn. Details on tree on species native to Indi- education.



**CONSERVATION DISTRICT** 

ana. These types of trees are uniquely suited to Hoosier soils and weather but most importantly, they are uniquely suited to support Hoosier wildlife - especially birds, insects and other pollinators.

Three-gallon trees are a great choice as they are easy to maneuver and plant, economical and will grow quickly. In addition to native trees, 15-gallon watering bags are also available in this year's sale.

A5

8/19/2019

All tree sale proceeds go This tree sale focuses back into conservation and

# Westfield Washington Public Library forms foundation, hires executive director

#### The REPORTER

ington Public Library announced last Wednesday the formation of the Westfield Washington Public Library Foundation and the hiring of Erin K. Downey as the Executive Director of the foundation. The WWPL Foundation was founded to support the goals and priorities of the library and work closely with the administration in planning and funding projects that benefit the library's patrons.

The Westfield Wash- tively raise awareness, serves," said Ms. Downey. design and production of advocate for as well as "The public library is the marketing and advertising fundraise for the Westfield cornerstone of any com-Washington Public Library munity and we want to in an effort to obtain contributions from individuals, foundations, corporations and other organizations to help fund programs above versity with a B.S. in Interand beyond what public national Management with funding currently provides.

> "I am looking forward to the task of helping the Marketing Director for Som-Westfield Washington Public Library grow and expand to meet the needs of West- firm's marketing strategy

make sure that the Westfield Washington Public Library is the best it can be.'

A graduate of Butler Unia focus in marketing, Ms. Downey previously was the mer Barnard, LLC where she was responsible for the

Ms. Downey will ac- field and the community it and budget along with the material. Most recently, Ms. Downey was the President of Downey Designs, a residential interior design firm.

Ms. Downey participated in the Habitat for Humanity Women's Build 2019 and is currently on the planning committee for the Westfield Youth Assistance second annual Boots and Bling event that raises money for the Westfield Youth Assistance Program.

Maple Knoll PUD to the Springmill Pointe PUD District. • 1909-PUD-31; Atwater PUD; North of the intersection of Casey Road and 193rd Street, Olthof Homes, LLC by Nelson & Frankenberger requests a change of zoning for approximately 100 acres +/- in the AG-SF 1: Agricultural / Single-<sup>2</sup>amily Rural District to the Atwater PUD District.

1909-ZOA-02; Unified Development Ordinance Amendment (Fall 2019);

The City of Westfield requests approval of an ordinance to amend various provisions of the Westfield-Washington Township Unified Development Ordinance

Specific details regarding the requests may be obtained from the Westfield Economic and Community Development Department, 2728 East 171st Street, Westfield, Indiana 46074 or by calling (317) 804-3170.

Written suggestions or objections relative to the requests may be filed with the Secretary of the Commission at the Westfield Economic and Community bevelopment Department, 2728 East 171st Street, Westfield, Indiana 46074 at or before the hearing will be considered. Oral comments concerning the proposals will be heard at the aforementioned public hearing. Such hearing may be continued from time to time as may be found necessary.

Westfield-Washington Township Advisory Plan Commission Westfield Economic and Community Development Department 2728 East 171st Street, Westfield, Indiana 46074 www.westfield.in.gov RL2575

8/19/2019

STATE OF INDIANA IN THE HAMILTON SUPERIOR 3 COURT ) SS: COUNTY OF HAMILTON ) CAUSE NO. 29D03-1908-EU-000325 N THE MATTER OF THE UNSUPERVISED ESTATE OF MARTHA CAROLYN BARNES Deceased NOTICE OF ADMINISTRATION

Notice is hereby given that NANCY J. BAKER was on the date of August 14, 2019, appointed Personal Representative of the Estate of MARTHA CAROLYN BARNES, deceased, who died on May 3, 2019. The Personal Representative is authorized to proceed pursuant to the statutory provisions of the Indiana Code overning Unsupervised Administration.

All persons having claims against said estate, whether or not now due, must file the ame in the office of the Clerk of this Court within three (3) months from the date of the first publication of this notice, or within nine (9) months after the decedent's eath, whichever is earlier, or said claims will be forever barred. Dated at Noblesville, Indiana, this day of August 14. 2019

Kathy Kreag Williams

Clerk of the Superior Court No. 1 of Hamilton County, Indian Attorney for the Estate: Gracia-Jean Darling (20631-49) MEYER LAW LLC P.O. Box 40366 Indianapolis, IN 46240 Telephone: (317)407-4571 8/19/2019, 8/26/2019

# Movie Nights at the Plaza return to Carmel City Center

#### The REPORTER

Carmel City Center is excited to play host to two Movie Nights on the Plaza. The first viewing will take place on Friday, Aug. 23. Viewers will enjoy a double feature beginning at 6 p.m. with Incredibles 2, *Returns* starting at 8 p.m.

Night on the Plaza is scheduled for Friday, Sept. 6. Viewers will again enjoy a double feature beginning at 6 p.m. with *The Lego Movie 2*, followed by the 2019 version of *Dumbo* at 8 p.m. Come out on the plaza

tertainment in an open-air may be canceled or desetting. Movies will be layed. viewed on the interior plaza of Carmel City Center located at the southwest on Hanover Court adjacent corner of City Center Drive to Nine+Roxy and Adden- and Range Line Road. Parkdum. A limited number of ing is available along the outdoor chairs will be pro- street and surface parking followed by Mary Poppins vided on a first-come, first- is available on plaza level served basis. Visitors are (accessible from City Cen-The second Movie invited to bring their own ter Drive) and in the underchairs and blankets and arrive early to secure a prime viewing spot. In addition, Books & Brews will be on the plaza taking food and drink orders with a special Movie Night Menu.

In the event of inclem- ter.com.

for some free family en- ent weather, screenings

Carmel City Center is ground garage (accessible from Range Line Road as well as City Center Drive) and in the Veterans Way garage.

For more information, please visit carmelcitycen-





#### NOTICE TO BIDDERS Solicitation documents for purchasing SURPLUS TECHNOLOGY EQUIPMENT

from the Hamilton Southeastern School Corporation are available on the web site www.hseschools.org. (Please refer the link near the bottom of the HSE home page.) This website is the official source for all documents related to this olicitation. Hamilton Southeastern School Corporation is not responsible for documents distributed through any other

#### **ITEMS FOR PURCHASE:**

Model	iPad 2 WiFi Only	iPad 4 WiFi Only	iPad Air WiFi Only	iPad Air WiFi Only	iPad Air 2 WiFi Only		iPad 6th Gen. WiFi only
Quantity in working condition	42	361	3587	6	0	0	0
Damaged	5	7	251	0	8	3	0
Non- Repairable	0	0	24	0	21	7	1
Memory	16 GB	16 GB	16 GB	32 GB	16 GB	32 GB	32 GB

DEADLINE FOR SUBMISSION: prior to 10:00 am local time (EST) September 6, 2019 RECORDING OF PROPOSERS: 11:00 am local time (EST) September 6, 2019 LOCATION: Hamilton SE Schools Administration 13485 Cumberland Rd., Fishers, IN 46038

Vendors shall submit bids according to the Instructions, Provisions and Specifications stated in the solicitation documents. Questions should be addressed via email to HSE's Director of Infrastructure Technologies, Tom Kouns (tkouns@hse.k12.in.us) 8/19/2019. 8/26/2019 1.2570

# Accuracy Matters The Reporter & 4th Hawk Consulting

## **Public Notices**

STATE OF INDIANA       )       IN THE HAMILTON         SS:       CIRCUIT COURT         COUNTY OF HAMILTON       )       Case No. 29C01-0907-MI-006722         IN RE THE NAME CHANGE OF:       )         Mauricio Gomez       )         Petitioner       )         NOTICE OF PETITION FOR CHANGE OF NAME         Mauricio Gomez Palacio, whose mailing address is: 1022 Stansfield Dr.,         Carmel, IN 46032, Hamilton County, Indiana, hereby gives notice that he filed         a petition in the Hamilton County Circuit Court requesting that his name be         changed to Mauricio Gomez Palacio.         Notice is further given that hearing will be held on said Petition on October         11, 2019 at 10:00 o'clock a.m., One Hamilton County Square Suite 337         Noblesville. In. 46060         Mauricio Gomez Palacio         Petitioner         Date: July 18, 2019         ATTEST:         Kathy Kreag Williams         Clerk, Hamilton County Circuit Court         RL2512       8/5/2019, 8/12/2019         STATE OF INDIANA       )       IN THE HAMILTON COUNTY         SS:       SUPERIOR COURT NO. 1         COUNTY OF HAMILTON       Cause No. 29D01-1907-DN-006408         IN RE THE MARRIAGE OF:       )         BRIAN R. SAVARY,       ) <td>NOTICE OF SHERIFF'S SALE           By virtue of a certified copy of a decree to me directed from the Clerk of Hamilton Circuit Court of Hamilton County, Indiana, in Cause No. 29C01-1812- MF-011693 wherein U.S. Bank National Association, as Trustee for Structured Asset Securities Corporation, Mortgage Pass-Through Certificates, Series 2006-EQ1 was Plaintiff, and Willie M. Brown alk/a Willie Brown, Jr, and Indiana Housing &amp; Community Development Authority were Defendants, required me to make the sum as provided for in said Decree with interest and cost, I will expose at public sale to the highest bidder, on the 19th day of September, 2019, at the hour of 10:00 a.m. to 12:00 p.m. or as soon thereafter as is possible, at 18100 Cumberland Road, Noblesville, IN 46060 the fee simple of the whole body of Real Estate in Hamilton County, Indiana, as per plat thereof, recorded November 13,2002, In Plat Cabinet 3, Slide 90, as Instrument #2002-86424, in the Office of the Recorder of Hamilton County, Indiana.           More commonly known as 13172 Antonia Blvd, Carmel, IN 46074-8326 Parcel No. 29-09-30-002-002.000-018           Together with rents, issues, income and profits thereof, said sale will be made without relief from valuation or appraisement laws.           Dennis J. Quakenbush II Sheriff           MATTHEW S. LOVE           Plaintiff Attorney           Attorney # 18762-29           FEIWELL &amp; HANNOY, P.C.           8415 Allison Pointe Boulevard, Suite 400           Indianapolis, IN 46250           (317) 237-2727</td> <td>NOTICE OF SHERIFF'S SALE           TO THE OWNERS OF THE WITHIN DESCRIBED REAL ESTATE AND ALL INTERESTED PARTIES           By virtue of a certified copy of a decree to me directed from the Clerk of Circuit Court of Hamilton County, Indiana, in Cause No.: 29C01-1905-CC-4223, wherein The Maples at Springmill Owners Association, Inc. was Plaintiff and The Unknown Heirs and Legatees of Ann M. Rossmann (deceased), and United States of America - Secretary of Housing and Urban Development were Defendants, requiring me to make the sum as provided for in said Decree with interest and costs, I will expose at public sale to the highest bidder, on the 19th day of September 2019, at the hour(s) of 10:00am-12:00pm of said day, at the Hamilton County Sheriff's Office, 18100 Cumberland Rd; Noblesville, Indiana, the fee simple of the whole body of Real Estate, in Hamilton County, Indiana: Unit 56 in The Maples at Springmill Block #15 of Section One, created by Declaration of Condominium Ownership for The Maples at Springmill Condominiums recorded June 29, 2006 as Instrument No. 200600037422, as shown in the Final Condominium Site Plan recorded November 12, 2008 as Instrument No. 2008056080, re-recorded November 12, 2008 as Instrument No. 2008058209 in the Office of the Recorder of Hamilton County, Indiana. Together with an undivided percentage of interest in common areas. Commonly known as: 16942 Maple Springs Way, Westfield, Indiana 46074 Township: Washington Together with rents, issues, income and profits thereof, said sale will be made without relief from valuation or appraisement laws. Dennis J. Quakenbush II Sheriff of Hamilton County</td>	NOTICE OF SHERIFF'S SALE           By virtue of a certified copy of a decree to me directed from the Clerk of Hamilton Circuit Court of Hamilton County, Indiana, in Cause No. 29C01-1812- MF-011693 wherein U.S. Bank National Association, as Trustee for Structured Asset Securities Corporation, Mortgage Pass-Through Certificates, Series 2006-EQ1 was Plaintiff, and Willie M. Brown alk/a Willie Brown, Jr, and Indiana Housing & Community Development Authority were Defendants, required me to make the sum as provided for in said Decree with interest and cost, I will expose at public sale to the highest bidder, on the 19th day of September, 2019, at the hour of 10:00 a.m. to 12:00 p.m. or as soon thereafter as is possible, at 18100 Cumberland Road, Noblesville, IN 46060 the fee simple of the whole body of Real Estate in Hamilton County, Indiana, as per plat thereof, recorded November 13,2002, In Plat Cabinet 3, Slide 90, as Instrument #2002-86424, in the Office of the Recorder of Hamilton County, Indiana.           More commonly known as 13172 Antonia Blvd, Carmel, IN 46074-8326 Parcel No. 29-09-30-002-002.000-018           Together with rents, issues, income and profits thereof, said sale will be made without relief from valuation or appraisement laws.           Dennis J. Quakenbush II Sheriff           MATTHEW S. LOVE           Plaintiff Attorney           Attorney # 18762-29           FEIWELL & HANNOY, P.C.           8415 Allison Pointe Boulevard, Suite 400           Indianapolis, IN 46250           (317) 237-2727	NOTICE OF SHERIFF'S SALE           TO THE OWNERS OF THE WITHIN DESCRIBED REAL ESTATE AND ALL INTERESTED PARTIES           By virtue of a certified copy of a decree to me directed from the Clerk of Circuit Court of Hamilton County, Indiana, in Cause No.: 29C01-1905-CC-4223, wherein The Maples at Springmill Owners Association, Inc. was Plaintiff and The Unknown Heirs and Legatees of Ann M. Rossmann (deceased), and United States of America - Secretary of Housing and Urban Development were Defendants, requiring me to make the sum as provided for in said Decree with interest and costs, I will expose at public sale to the highest bidder, on the 19th day of September 2019, at the hour(s) of 10:00am-12:00pm of said day, at the Hamilton County Sheriff's Office, 18100 Cumberland Rd; Noblesville, Indiana, the fee simple of the whole body of Real Estate, in Hamilton County, Indiana: Unit 56 in The Maples at Springmill Block #15 of Section One, created by Declaration of Condominium Ownership for The Maples at Springmill Condominiums recorded June 29, 2006 as Instrument No. 200600037422, as shown in the Final Condominium Site Plan recorded November 12, 2008 as Instrument No. 2008056080, re-recorded November 12, 2008 as Instrument No. 2008058209 in the Office of the Recorder of Hamilton County, Indiana. Together with an undivided percentage of interest in common areas. Commonly known as: 16942 Maple Springs Way, Westfield, Indiana 46074 Township: Washington Together with rents, issues, income and profits thereof, said sale will be made without relief from valuation or appraisement laws. Dennis J. Quakenbush II Sheriff of Hamilton County
TERIA MAT'AM ) F/K/A TERRII YVETTE SAVARY, )	Clay Township	Thrasher Buschmann & Voelkel, P. C. Steven C. Eamhart, Esq.
Respondent	The Sheriff's Department does not warrant the	151 N. Delaware St; Suite 1900
ORDER SETTING FINAL HEARING Comes now the Petitioner, Brian R. Savary, by counsel, Jesse G. Pace, and	accuracy of the street addressed published herein. NOTICE	Indianapolis, IN 46204 The Sheriff's Department does not warrant the accuracy of the street address
after having filed his Praecipe for Final Hearing; And the Court having reviewed the same, orders as follows:	FEIWELL & HANNOY, P.C. IS A DEBT COLLECTOR. RL2537 8/12/2019, 8/19/2019, 8/26/2019	published herein. <i>RL2533</i> 8/12/2019, 8/19/2019, 8/26/2019
IT IS THEREFORE ORDERED, ADJUDGED AND DECREED that a final hearing shall be held in this matter on October 1, 2019 at 8:30 am. (15 minutes).		
Date: July 23, 2019	NOTICE OF SHERIFF'S SALE By virtue of a certified copy of a decree to me directed from the Clerk of	TO THE OWNERS OF THE WITHIN DESCRIBED REAL ESTATE AND ALL INTERESTED PARTIES:
<u>Michael A. Casati</u> JUDGE, Hamilton Superior Court 1	the Circuit Court of Hamilton County, Indiana, in Cause No. 29D01-1006- MF-000806, wherein U.S. Bank National Association, as Trustee for Structured	NOTICE OF SHERIFF'S SALE
RL2522 8/5/2019, 8/12/2019, 8/9/2019	Adjustable Rate Mortgage Loan Trust, Mortgage Pass-Through Certificates, Series 2005-16XS was Plaintiff, and Robert P. Barbato, Gina M. Barbato a/k/a	By virtue of a certified copy of a decree to me directed from the Clerk of the Superior Court of Hamilton County, Indiana, in Cause No. 29D05-
STATE OF INDIANA ) IN THE HAMILTON COUNTY	Gina Barbato and Mortgage Electronic Registration Systems, Inc, were the	1807-MF-006515, wherein Forum Credit Union was plaintiff and Fred A. Vandevander, et. al., were the defendants, requiring me to make the sum as
) SS:CIRCUIT/SUPERIOR COURTCOUNTY OF HAMILTON)Cause No. 29D03-1907-PL-006616	<i>Defendants</i> , requiring me to make the sum as provided for in said Decree with interest and costs, I will expose at public sale to the highest bidder, on the <b>19th</b>	provided for in said Decree with interest and costs, I will expose at public sale to the highest bidder, on the <b>26th day of September</b> , <b>2019</b> , at the hour of <b>10:00</b>
HSBC BANK USA, N.A., AS TRUSTEE ON BEHALF OF ACE ) SECURITIES CORP. HOME EQUITY LOAN TRUST AND FOR THE )	day of September, 2019, at 10:00 a.m. to 12:00 p.m. of said day, at the 18100 Cumberland Road, Noblesville, IN 46060, the fee simple of the whole body of	am to 12:00 p.m. or as soon thereafter as is possible, at 18100 Cumberland Place
REGISTERED HOLDERS OF ACE SECURITIES CORP. HOME EQUITY )	Real Estate in Hamilton County, Indiana:	Road, Noblesville, IN 46060, the fee simple of the whole body of real estate in Hamilton County, Indiana:
LOAN TRUST, SERIES 2005-SD3, ASSET BACKED PASS-THROUGH ) CERTIFICATES, )	Lot Numbered 23 in Clay Springs, Section Two, an Addition in Hamilton County, Indiana, as per Plat thereof Recorded as Instrument Number	Lot 5 in Cumberland Ridge Estates, the plat of which is recorded in
Plaintiff, ) v. )	9549810 in the Office of the Recorder of Hamilton County, Indiana.	Plat Book 6, Pages 49-50, in the Office of the Recorder of Hamilton County, Indiana.
FAMILYCREDIT CONNECTION; UNKNOWN CLAIMANTS;	29-09-33-006-010.000-018 and commonly known as: 1386 Clay Spring Drive, Carmel, IN 46032.	More Commonly known as: 9909 Cumberland Ridge Lane, Fishers, IN 46037
and ALL THE WORLD, ) Defendants. )	Subject to all liens, encumbrances, rights of redemption, easements and restrictions of record not otherwise foreclosed and extinguished in the	Parcel No. 29-15-08-102-008.000-007 (13-15-08-01-02-008.000)
NOTICE OF SUIT From the State of Indiana to the Defendants above named, and any other	proceedings known as Cause #29D01-1006-MF-000806 in the Superior Court	Together with rents, issues, income and profits thereof, said sale will be without relief from valuation or appraisement laws.
person who may be concerned: You are hereby notified that you have been sued	of the County of Hamilton Indiana, and subject to all real estate taxes, and assessments currently due, delinquent or which are to become a lien.	Mark J. Bower Sheriff of Hamilton County, Indiana
in the Court above named. The nature of the suit against you is: COMPLAINT FOR DECLARATORY JUDGMENT ("Complaint") concerning the release of	Said sale will be made without relief from valuation or appraisement laws. If the sale is set aside for any reason, the Purchaser at the sale shall be entitled	Fall Creek Township
a mortgage lien attached to real property commonly known as 12645 Walrond	only to a return of the deposit paid. The Purchaser shall have no further recourse	9909 Cumberland Ridge Land Fishers, IN 4603
Road, Fishers, Indiana, 46037, Hamilton County, State of Indiana, legally described as follows:	against the Mortgagor, the Mortgagee, or the Mortgagee's Attorney. Dennis J. Ouakenbush II	Street Address
LOT NUMBER IN WALDROND ROAD SUBDIVISION, SECTION TWO, AN ADDITION IN HAMILTON COUNTY, INDIANA, AS PER PLAT	Hamilton County Sheriff	Jennifer R. Fitzwater, Attorney No. #22981-49-A
THEREOF, RECORDED IN PLAT BOOK 13, PAGE 57, IN THE OFICE OF	DOYLE & FOUTTY, P.C. 41 E Washington St., Suite 400	Mercer Belanger One Indiana Square, Suite 1500
THE RECORDER OF HAMILTON COUNTY, INDIANA. A.P. Number 13-11-27-00-02-008.000	Indianapolis, IN 46204	Indianapolis, IN 46204
This summons by publication is specifically directed to the following named Defendants whose whereabouts are unknown: FAMILYCREDIT	Township	(317) 636-3551 The Sheriff's Department does not warrant the accuracy of the street
CONNECTION; UNKNOWN CLAIMANTS; AND ALL THE WORLD If you	1386 Clay Spring Drive, Carmel, IN 46032 Street Address	address published herein. RL2534 8/12/2019, 8/19/2019, 8/26/2019
have a claim for relief against the plaintiff arising from an interest in the real property described above, you must assert it in your written answer to Plaintiff's	The Sheriffs Department does not warrant the accuracy of the street address published herein.	0/12/2019, 0/19/2019, 0/20/2015
Complaint for Declaratory Judgment. You or your attorney must answer the	DOYLE & FOUTTY, P.C. IS A DEBT COLLECTOR	NOTICE OF SHERIFF'S SALE
Complaint in writing, within thirty (30) days after the last notice of the action is published, and in case you fail to do so, judgment by default may be entered	RL2539 8/12/2019, 8/19/2019, 8/26/2019	By virtue of a certified copy of a decree to me directed from the Clerk of Hamilton Circuit Court of Hamilton County, Indiana, in Cause No. 29C01-
against you for what the plaintiff has demanded. Respectfully submitted,	NOTICE OF SHERIFF'S SALE	1901-MF-000957 wherein M&T Bank was Plaintiff, and Steve Sangeorzan, Dana Sangeorzan and Saxony Residential Neighborhood Association, Inc, were
HINSHAW & CULBERTSON LLP	By virtue of a certified copy of a decree to me directed from the Clerk of the <i>Circuit</i> Court of Hamilton County, Indiana, in Cause No. 29D01-1902-	Defendants, required me to make the sum as provided for in said Decree with
By: /s/ <u>Jennifer L. Fisher</u> Jennifer L. Fisher (31967-64)	MF-001552, wherein Selene Finance LP was Plaintiff, and Nicholas S.	interest and cost, I will expose at public sale to the highest bidder, on the 19th day of September, 2019, at the hour of 10:00 a.m. to 12:00 p.m. or as soon
jfisher@hinshawlaw.com Attorneys for Plaintiff	Kordsiemon a/k/a Nicholas Steven Kordsiemon Sr. and Elisa A. Kordsiemon a/k/a Elisa Ann Kordsiemon, were the Defendants, requiring me to make the sum as	thereafter as is possible, at 18100 Cumberland Road, Noblesville, IN 46060 the
322 Indianapolis Blvd.	provided for in said Decree with interest and costs, I will expose at public sale to the highest bidder, on the <b>19th day of September</b> , <b>2019</b> , <b>at 10:00 a.m. to 12:00</b>	fee simple of the whole body of Real Estate in Hamilton County, Indiana. Lot 150 in Saxony, Phase 3 an addition to the Town of Fishers, Hamilton
Suite 201 Schererville, IN 46375	p.m. of said day, at the 18100 Cumberland Road, Noblesville, IN 46060, the fee	County, as per plat thereof recorded August 9, 2005, in plat cabinet 3, slide 685 as instrument no. 2005-50731 m the office of the Recorder of Hamilton
219-864-5051 RL2523 8/5/2019, 8/12/2019, 8/9/2019	simple of the whole body of Real Estate in Hamilton County, Indiana: Lot Numbered Two (2) in Meadow Estates, a Subdivision in Hamilton	County, Indiana
	County, Indiana as per piat thereof recorded July 27,1995 as Instrument Number 8544799, amended by Certificate of Correction recorded August	More commonly known as 13013 Whitten Dr, Fishers, IN 46037-6203 Parcel No. 13-11-26-00-10-008.000/29-11-26-010-008-000-020
STATE OF INDIANA ) IN THE HAMILTON CIRCUIT COURT )SS:	16,1995 as Instrument Number 9547846 in the Office of the Recorder of	Together with rents, issues, income and profits thereof, said sale will be made without relief from valuation or appraisement laws.
COUNTY OF HAMILTON ) Case No. 29C01-1907-MI-006526 IN RE NAME CHANGE OF MINOR: )	Hamilton County, Indiana. 29-07-29-007-002.000-013	Dennis J. Quakenbush II
Ryder Maddox Aldrich Brow	and commonly known as: 10519 Hyacinth Ct, Indianapolis, IN 46060. Subject to all liens, encumbrances, rights of redemption, easements	Sherifi BRYAN K. REDMOND
Minor ) John Arthur Aldrich )	and restrictions of record not otherwise foreclosed and extinguished in the	Plaintiff Attorney
Petitioner.	proceedings known as Cause <b>#29D01-1006-MF-000806</b> in the Superior Court of the County of Hamilton Indiana, and subject to all real estate taxes, and	Attorney # 22108-29 FEIWELL & HANNOY, P.C.
ORDER SETTING HEARING Notice is hereby given that Petitioner John Arthur Aldrich, pro se, filed a	assessments currently due, delinquent or which are to become a lien.	8415 Allison Pointe Boulevard, Suite 400 Indianapolis, IN 46250
Verified Petition for Change of Name of Minor to change the name of minor	Said sale will be made without relief from valuation or appraisement laws. If the sale is set aside for any reason, the Purchaser at the sale shall be entitled	(317) 237-2727
child from Ryder Maddox Aldrich Brow to Ryder Maddox Aldrich. The petition is scheduled for hearing in this Court on October 11, 2019	only to a return of the deposit paid. The Purchaser shall have no further recourse	Fall Creek Township
at 10:00 a.m. which is more than thirty (30) days after the third notice of publication. Any person has the right to appear at the hearing and to file written	against the Mortgagor, the Mortgagee, or the Mortgagee's Attorney. <u>Dennis J. Quakenbush II</u>	The Sheriff's Department does not warrant the
objections on or before the hearing date. The parties shall report to One Hamilton	Hamilton County Sheriff DOYLE & FOUTTY, P.C.	accuracy of the street addressed published herein. NOTICE
County Square Suite 337 Noblesville. In 46060	DUILE & FUUILI, F.C.	

A6

DOYLE & FOUTTY, P.C. 41 E Washington St., Suite 400 Indianapolis, IN 46204

Noblesville

RL2535 FEIWELL & HANNOY, P.C. IS A DEBT COLLECTOR.

6/201

Date: July 18, 2019	$V \rightarrow V \rightarrow W'W'$
L	<u>Kathy Kreag William</u> Judicial Office
RL2524	8/5/2019, 8/12/2019, 8/9/201
STATE OF INDIANA	) IN THE HAMILTON )SS: CIRCUIT COURT
COUNTY OF HAMILTON	)SS: CIRCUIT COURT ) Case No. 29C01-1907-MI-006540
IN RE THE NAME CHANGE	OF:
Dzhantemirova, Alimat K Petitioner	)
NOTICE OF PE	TITION FOR CHANGE OF NAME
	whose mailing address is: 11501 Lantern Rd. alton County, Indiana, hereby gives notice that
	a petition in the Hamilton County Circuit Court
	anged to Alimat Khusinovna Dzhantemirova.
	hearing will be held on said Petition on October , One Hamilton County Square Suite 337
Noblesville. In. 46060	
<u>Alimat K Dzhantemirova</u> Petitioner	
Date: July 18, 2019	
	ATTEST <u>Kathy Kreag William</u>
	Clerk, Hamilton County Circuit Court
RL2525	8/5/2019, 8/12/2019, 8/9/201
	CE OF SHERIFF'S SALE
	WITHIN DESCRIBED REAL ESTATE AND ALI TERESTED PARTIES
	of a decree to me directed from the Clerk
of Circuit Court of Hamilton C	County, Indiana, in Cause No.: 29D02-1703-
	Farms Property Owners Association, Inc was known Heirs and Legatees of Luther C. Couch,
Myla Couch, Citimortgage, Inc.	c., Deutsche Bank National Trust Company as
	edit II Trust Series 2010-1, Secretary of Housing ed Sates of America - Internal Revenue Services,
	f Revenue and Capital One Bank (USA), N.A. were
	ake the sum as provided for in said Decree with
	e at public sale to the highest bidder, on the <b>19th</b> e hour(s) of <b>10:00am-12:00pm</b> of said day, at the
Hamilton County Sheriffs Office	ce, 18100 Cumberland Rd; Noblesville, Indiana,
	dy of Real Estate, in Hamilton County, Indiana: s, Section 19, an addition to the Town of Fisher:
	, as per plat thereof recorded in Plat Cabinet
1, Slide 154 as Instrument nu Hamilton County, Indiana.	umber 9105035 in the office of the Recorder of
	3 Tito Ct., Fishers, IN 46038
Together with rents issues	Township: Delawar income and profits thereof, said sale will be made
without relief from valuation o	
	Dennis J. Quakenbush
Thrasher Buschmann & Voelke	Sheriff of Hamilton Count el, P. C.
Steven C. Eamhart, Esq.	
151 N. Delaware St; Suite 1900 Indianapolis, IN 46204	U
	bes not warrant the accuracy of the street address
RL2546	published herein.
	. 8/12/2019, 8/19/2019, 8/26/201
STATE OF INDIANA	8/12/2019, 8/19/2019, 8/26/201           )         IN THE HAMILTON CIRCUIT COURT
STATE OF INDIANA COUNTY OF HAMILTON	8/12/2019, 8/19/2019, 8/26/201           IN THE HAMILTON CIRCUIT COURT           SS:           Case No. 29C01-1908-MI-007287
STATE OF INDIANA COUNTY OF HAMILTON IN RE NAME CHANGE OF M	8/12/2019, 8/19/2019, 8/26/201 ) IN THE HAMILTON CIRCUIT COURT )SS: ) Case No. 29C01-1908-MI-007287 MINOR: )
STATE OF INDIANA COUNTY OF HAMILTON IN RE NAME CHANGE OF M Gabriella Marie Voynovich Minor	8/12/2019, 8/19/2019, 8/26/201           IN THE HAMILTON CIRCUIT COURT           SS:           Case No. 29C01-1908-MI-007287
STATE OF INDIANA COUNTY OF HAMILTON IN RE NAME CHANGE OF N Gabriella Marie Voynovich Minor Crystal M. Linville	8/12/2019, 8/19/2019, 8/26/201 ) IN THE HAMILTON CIRCUIT COURT )SS: ) Case No. 29C01-1908-MI-007287 MINOR: )
STATE OF INDIANA COUNTY OF HAMILTON IN RE NAME CHANGE OF N Gabriella Marie Voynovich Minor Crystal M. Linville Petitioner.	8/12/2019, 8/19/2019, 8/26/201 ) IN THE HAMILTON CIRCUIT COURT )SS: ) Case No. 29C01-1908-MI-007287 MINOR: ) ) ) ) ) ) ) ) )
STATE OF INDIANA COUNTY OF HAMILTON IN RE NAME CHANGE OF N Gabriella Marie Voynovich Minor Crystal M. Linville Petitioner. ORDF Notice is hereby given that	8/12/2019, 8/19/2019, 8/26/201           )         IN THE HAMILTON CIRCUIT COURT           )SS:         )           Case No. 29C01-1908-MI-007287           MINOR:         )           )         )           ER SETTING HEARING           Petitioner Crystal M. Linville, pro se, filed a
STATE OF INDIANA COUNTY OF HAMILTON IN RE NAME CHANGE OF M Gabriella Marie Voynovich Minor Crystal M. Linville Petitioner. ORDF Notice is hereby given that Verified Petition for Change of	8/12/2019, 8/19/2019, 8/26/201         )       IN THE HAMILTON CIRCUIT COURT         )SS:       )         Case No. 29C01-1908-MI-007287         MINOR:       )         )       )         ER SETTING HEARING         Petitioner Crystal M. Linville, pro se, filed a         'Name of Minor to change the name of minor
STATE OF INDIANA COUNTY OF HAMILTON IN RE NAME CHANGE OF M Gabriella Marie Voynovich Minor Crystal M. Linville Petitioner. ORDE Notice is hereby given that Verified Petition for Change of child from Gabriella Marie Voy The petition is scheduled fo	8/12/2019, 8/19/2019, 8/26/201         IN THE HAMILTON CIRCUIT COURT         )SS:         ) Case No. 29C01-1908-MI-007287         MINOR:         )         (INOR:         )         (INOR:
STATE OF INDIANA COUNTY OF HAMILTON IN RE NAME CHANGE OF M Gabriella Marie Voynovich Minor Crystal M. Linville Petitioner. ORDF Notice is hereby given that Verified Petition for Change of child from Gabriella Marie Voy The petition is scheduled fo at 10:00 a.m. which is more the	8/12/2019, 8/19/2019, 8/26/201         )       IN THE HAMILTON CIRCUIT COURT         )SS:       )         Case No. 29C01-1908-MI-007287         MINOR:       )         )       )         ER SETTING HEARING         Petitioner Crystal M. Linville, pro se, filed a         'Name of Minor to change the name of minor         ynovich to Gabriella Marie Voynovich-Linville.         or hearing in this Court on November 1, 2019         an thirty (30) days after the third notice of
STATE OF INDIANA COUNTY OF HAMILTON IN RE NAME CHANGE OF M Gabriella Marie Voynovich Minor Crystal M. Linville Petitioner. ORDF Notice is hereby given that Verified Petition for Change of child from Gabriella Marie Voy The petition is scheduled fo at 10:00 a.m. which is more tha publication. Any person has the	8/12/2019, 8/19/2019, 8/26/201         )       IN THE HAMILTON CIRCUIT COURT         )SS:       )         Case No. 29C01-1908-MI-007287         MINOR:       )         )       )         ER SETTING HEARING         Petitioner Crystal M. Linville, pro se, filed a         'Name of Minor to change the name of minor         ynovich to Gabriella Marie Voynovich-Linville.         or haring in this Court on November 1, 2019         an thirty (30) days after the third notice of         e right to appear at the hearing and to file written
STATE OF INDIANA COUNTY OF HAMILTON IN RE NAME CHANGE OF M Gabriella Marie Voynovich Minor Crystal M. Linville Petitioner. ORDF Notice is hereby given that Verified Petition for Change of child from Gabriella Marie Voy The petition is scheduled fo at 10:00 a.m. which is more the publication. Any person has the objections on or before the hea County Square Suite 337 Nobl	8/12/2019, 8/19/2019, 8/26/201      IN THE HAMILTON CIRCUIT COURT )SS: ) Case No. 29C01-1908-MI-00728; MINOR: ) ER SETTING HEARING Pretitioner Crystal M. Linville, pro se, filed a `Name of Minor to change the name of minor ynovich to Gabriella Marie Voynovich-Linville. or hearing in this Court on November 1, 2019 an thirty (30) days after the third notice of e right to appear at the hearing and to file written ring date. The parties shall report to One Hamilton
STATE OF INDIANA COUNTY OF HAMILTON IN RE NAME CHANGE OF M Gabriella Marie Voynovich Minor Crystal M. Linville Petitioner. <b>ORDE</b> Notice is hereby given that Verified Petition for Change of child from Gabriella Marie Voy The petition is scheduled fo at 10:00 a.m. which is more the publication. Any person has the objections on or before the hea	8/12/2019, 8/19/2019, 8/26/201         )       IN THE HAMILTON CIRCUIT COURT         )SS:       )         Case No. 29C01-1908-MI-007287         MINOR:       )         )       )         ER SETTING HEARING         Petitioner Crystal M. Linville, pro se, filed a         'Name of Minor to change the name of minor         ynovich to Gabriella Marie Voynovich-Linville.         or hearing in this Court on November 1, 2019         an thirty (30) days after the third notice of         e right to appear at the hearing and to file written         ring date. The parties shall report to One Hamiltor         esville, In. 46060
STATE OF INDIANA COUNTY OF HAMILTON IN RE NAME CHANGE OF M Gabriella Marie Voynovich Minor Crystal M. Linville Petitioner. ORDF Notice is hereby given that Verified Petition for Change of child from Gabriella Marie Voy The petition is scheduled fo at 10:00 a.m. which is more the publication. Any person has the objections on or before the hea County Square Suite 337 Nobl	8/12/2019, 8/19/2019, 8/26/201     IN THE HAMILTON CIRCUIT COURT     SS:     Case No. 29C01-1908-MI-007287     MINOR:     )     Case No. 29C01-1908-MI-007287     MINOR:     )     )     CER SETTING HEARING     Pretitioner Crystal M. Linville, pro se, filed a     Name of Minor to change the name of minor     ynovich to Gabriella Marie Voynovich-Linville.     or hearing in this Court on November 1, 2019     an thirty (30) days after the third notice of     e right to appear at the hearing and to file written     ring date. The parties shall report to One Hamilton

# **Submit Public Notices To:** PublicNotices@ReadTheReporter.com

Noblesville	
Township	NOTICE OF SHERIFF'S SALE
10519 Hyacinth Ct, Indianapolis, IN 46060	By virtue of a certified copy of a decree to me directed from the Clerk of
Street Address	Hamilton Circuit Court of Hamilton County, Indiana, in Cause No. 29C01-1904-
The Sheriffs Department does not warrant the accuracy of the street address	MF-003405 wherein PennyMac Loan Services, LLC was Plaintiff, and Lisa A.
published herein.	Dillinger and Neil J. Dillinger were Defendants, required me to make the sum
DOYLE & FOUTTY, P.C. IS A DEBT COLLECTOR	as provided for in said Decree with interest and cost, I will expose at public sale
RL2540 8/12/2019, 8/19/2019, 8/26/2019	to the highest bidder, on the <b>19th day of September</b> , <b>2019</b> , at the hour of <b>10:00</b>
	<b>a.m. to 12:00 p.m.</b> or as soon thereafter as is possible, at 18100 Cumberland
TO THE OWNERS OF THE WITHIN DESCRIBED REAL ESTATE AND	Road, Noblesville, IN 46060 the fee simple of the whole body of Real Estate in Hamilton County, Indiana.
ALL INTERESTED PARTIES	Lot Numbered 52 in Green Valley Estates, Section 4, a Subdivision in
NOTICE OF SHERIFF'S SALE	Hamilton County, Indiana, as per plat thereof recorded in Plat Book 3, page
By virtue of a certified copy of a decree directed to me from the Clerk of	91-92 in the Office of the Recorder of Hamilton County, Indiana.
the Superior Court of Hamilton County, Indiana, in Cause No. 29D02-1904-	
MF-003850, wherein The Bank of New York Mellon, F/K/A The Bank of New	More commonly known as 19235 Green Meadows Ct, Noblesville, IN 46060-1131
York as trustee for registered Holders of CWABS, Inc., Asset-Backed Certificates, Social 2004 5 was Plaintiff and James J. Kay, In. et al. was the Defendants	Parcel No. 29-07-30-202-016.000-012
Series 2004-5 was Plaintiff, and James J. Kay, Jr., et. al., were the Defendants,	Together with rents, issues, income and profits thereof, said sale will be made
requiring me to make the sum as provided for in said Decree with interest	without relief from valuation or appraisement laws.
and costs, I will expose at public sale to the highest bidder on the <b>19th day of</b>	Dennis J. Quakenbush II
September 2019, at the hour of 10:00 a.m. to 12:00 p.m. of said day at the	Sheriff
Hamilton County Sheriffs Department the fee simple of the whole body of real	BARRY T. BARNES
estate in Hamilton County, Indiana:	Plaintiff Attorney
The West Half of Lots Numbered 52, 53 and 54 in Thistlewaite's Park	Attorney # 19657-49
Addition to the Town of Sheridan, Indiana, except the following: Beginning	FEIWELL & HANNOY, P.C.
at the Northwest corner of said Lot 54 and run thence East 66 feet; thence	8415 Allison Pointe Boulevard, Suite 400
South 42 feet, 4 inches; thence West 66 feet; thence North 42 feet 4 inches to	Indianapolis, IN 46250
the place of beginning.	(317) 237-2727
State Parcel No. PARCEL NUMBER 29-01-31-404-019.000-002	Noblesville
More Commonly known as: 307 West 6th Street, Sheridan, IN 46069	Township
Township: Adams	The Sheriff's Department does not warrant the
Together with rents, issues, income, and profits thereof, said sale will be made	accuracy of the street addressed published herein.
without relief from valuation or appraisement laws.	NOTICE
All sales are subject to any first and prior liens, taxes and assessments legally	FEIWELL & HANNOY, P.C. IS A DEBT COLLECTOR.
levied and assessed thereon. Neither the Sheriff nor the Plaintiff in this case	<i>RL2536</i> 8/12/2019, 8/19/2019, 8/26/2019
warrants either expressly or implied any title, location or legal description of any	
real estate sold at the sale. Any prospective bidder should obtain their own title	TO THE OWNERS OF THE WITHIN DESCRIBED REAL ESTATE AND
evidence before making any bid on any properties subject to this sale.	ALL INTERESTED PARTIES
Dennis J. Quakenbush II Umilton County Shoriff	STATE OF INDIANA ) IN THE CIRCUIT COURT OF
Hamilton County Sheriff	) SS: HAMILTON COUNTY
Jason E. Duhn (26807-06)	COUNTY OF HAMILTON ) NOBLESVILLE, INDIANA
Shapiro Van Ess, Phillips & Barragate, LLP	) CAUSE NO. 29C01-1810-MF-010074
4805 Montgomery Road, Suite 320	ROUNDPOINT MORTGAGE SERVICING )
Norwood, OH 45212 (512)206 8100 Farry (847)627 8805	CORPORATION
(513)396-8100 Fax: (847)627-8805	PLAINTIFF )
jduhn@logs.com	vs
The Sheriff's Department does not warrant the accuracy of the street	VIRGIL D. WILLIAMS; DENISHA D. WILLIAMS; )
addressed published herein	BMO HARRIS BANK NATIONAL ASSOCIATION, )
RL2541 8/12/2019, 8/19/2019, 8/26/2019	SUCCESSOR BY MERGER TO FIRST INDIANA )
	BANK, N.A.; OAKMONT PROPERTY OWNERS )
NOTICE OF SHERIFF'S SALE	ASSOCIATION, INC.
By virtue of a certified copy of a decree to me directed from the Clerk of	DEFENDANTS )
the Superior Court of Hamilton County, Indiana, in Cause No. 29D02-1905-	NOTICE OF SHERIFF'S SALE OF REAL ESTATE
PL-004886, wherein Gary Helgemo and Rise Helgemo were Plaintiffs, and David	By virtue of an Order of Sale, directed to me from the Clerk of the Hamilton
Dishong, Sharon Dishong, Unknown Tenants, Internal Revenue Service, State	Circuit Court and pursuant to a Judgment of Foreclosure entered on July 1,
of Indiana, Citibank (South Dakota), NA, Discover Bank, Tom Wood Ford, and	<b>2019</b> , I will expose to public sale to the highest bidder for cash in hand, at the
Portfolio Recovery Associates were Defendants, requiring me to make the sum	office of the Sheriff of Hamilton County, in Hamilton County, Indiana, located
as provided for in said Decree with interest and costs, I will expose at public sale	at 18100 Cumberland Rd., Noblesville, IN 46060 on September 19, 2019, at
to the highest bidder, on the 19th day of September 2019, at the hour of 10:00	10:00 a.m. to 12:00 p.m. Local Time, the fee simple title together with the rents,
a.m. to 12:00 p.m. of said day at the Hamilton County Sheriffs Department the	profits, issues and income or so much thereof as may be sufficient to satisfy said
tee simple of the whole body of real estate in Hamilton County, Indiana:	judgment, interest, costs and accruing costs of the following described real estate
NORTH HARBOUR Block 14 Lot 428 S 15 T19 R 04	located in Hamilton County, Indiana, to-wit:
More commonly known as 207 Sedwick Court, Noblesville, IN 46062	Lot No. 178 in Section 7 of Oakmont Green, as per plat thereof recorded
Parcel No. 11-06-15-03-04-018.000	in Plat Cabinet 2, Slide 151, as Instrument No. 9846097, in the Office of the
Together with rents, issues, income, and profits thereof, said sale will be made	Recorder of Hamilton County, Indiana.
without relief from valuation or appraisement laws.	Commonly known as: 18034 Kinder Oak Drive, Noblesville, IN 46062-7527
Dennis J. Quakenbush II	State Parcel Number: 29-06-35-005-023.000-013
Hamilton County Sheriff	Township: Noblesville
Kyle B. Blowers (29112-48)	This sale is to be made in all respects pursuant to an act of the General Assembly
Attorney for Plaintiffs	of the State of Indiana, approved March 7, 1931, and entitled An act concerning
Noblesville	proceedings in actions to foreclose real estate mortgages, providing for the
Township The Shoriff's Department does not warment the accuracy of the street	sale and custody of the mortgaged premises and repealing all laws conflicting
The Sheriff's Department does not warrant the accuracy of the street	therewith (see Indiana Code).
addressed published herein	It is further provided by law that there shall be no redemption from such sale, and the purchaser at such sale, upon complying with the terms of his purchase
RL2542 8/12/2019, 8/19/2019, 8/26/2019	and the purchaser at such sale, upon complying with the terms of his purchase, shall be entitled to immediately receive from the undersigned, Sheriff of
LEGAL ADVERTISEMENT	Hamilton County, a deed conveying to him, the purchaser, the fee simple title in
NOTICE OF PUBLICATION PURSUANT TO 327 IAC 15-5-5	and to said real estate.
NOTICE OF FUBLICATION FURSUANT TO 527 TAC 15-5-5 NOTICE OF CONSTRUCTION ACTIVITY	Taken as the property of the Defendants) stated above at the suit of RoundPoint
Grand Communities, LLC (f/k/a Grand Communities, Ltd.), 3940 Olympic	Mortgage Servicing Corporation. Said sale to be without relief from valuation
Blvd., Suite 100, Erlanger, Kentucky 41018 is submitting an NOI letter to notify the	and/or appraisement laws.
Indiana Department of Environmental Management of our intent to comply with	**
the requirements under 327 IAC 15-5 to discharge storm water from construction	The Sheriff's Department does not warrant the accuracy of the street address published herein.
activities for the following project: The Woods at Thorpe Creek – Section Five,	address published herein. Dennis J. Quakenbush II
Located at 11991 Florida Rd., Fortville, IN 46040, Fall Creek Township, Hamilton	Sheriff of Hamilton County
County, Indiana. Run-off from the project site will discharge to a detention pond,	Attorney for Plaintiff

ultimately to Thorpe Creek. Said Construction Activity is a "Land Disturbing Activity" regulated under Rule

of 327 IAC 15 relating to erosion control for storm water runoff. The Notice of Intent and Construction Plans for this subdivision are available for examination during regular business hours at the office of Projects Plus, 2650 Fairview Place, Suite W, Greenwood, Indiana 46142. (317) 882-5003. 8/19/2019 RL2560

 <u>Dennis J. Quakenbush II</u>
 Sheriff of Hamilton County Codilis Law LLC 8050 Cleveland Place Merrillville, IN 46410 (219) 736-5579 Atty File: 1031078 This firm is deemed to be a debt collector. 8/12/2019, 8/19/2019, 8/26/2019 RL2538

## Public Notices

#### NOTICE OF REAL PROPERTY TAX SALE Hamilton County Indiana Beginning 10:00 AM, 09/19/2019 Hamilton County Government & Judicial Building, One Hamilton County Square, Noblesville 46060 Local Time

#### Hamilton County

Pursuant to the laws of the Indiana General Assembly, notice is hereby given that the following described property is listed for sale for delinquent taxes and/ or special assessments. The county auditor and county treasurer will apply on or after 08/30/2019 for a court judgment against the tracts or real property for an amount that is not less than the amount set out below and for an order to sell the tracts or real property at public auction to the highest bidder, subject to the right of redemption. Any defense to the application for judgment must be filed with the Hamilton County Superior 3 Court and served on the county auditor and treasurer before 08/30/2019. The court will set a date for a hearing at least seven (7) days before the advertised date of sale and the court will determine any defenses to the application for judgment at the hearing. The county auditor and the county treasurer are entitled to receive all pleadings, motions, petitions, and other filings related to the defense to the application for judgment. Such sale will be held on 09/19/2019 at the Hamilton County Government &

Judicial Building, One Hamilton County Square, Noblesville 46060 and that sale will continue until all tracts and real property have been offered for sale.

Property will not be sold for an amount which is less than the sum of: (A) the delinquent taxes and special assessments on each tract or item of real

property; and (B) the taxes and special assessments on the real property that are due and

payable in the year of the sale, whether or not they are delinquent; and (C) all penalties due on the delinquencies, and

(D) an amount prescribed by the county auditor that equals the sum of: (1) twenty-five dollars (\$25) for postage and publication costs; and

(2) any other costs incurred by the county that are directly attributable to the tax sale; and

(E) any unpaid costs due under IC 6-1.1-24-2(c) from a prior tax sale. No property listed below shall be sold if, at any time before the sale, the Total

Amount for Judgment is paid in full. If the real property is sold in the tax sale, the amount required to redeem such property will be 110% of the minimum bid for which the tract or real property was offered at the time of sale, if redeemed not more than six (6) months after the date of sale, or 115% of the minimum bid for which the tract or real property was offered at the time of sale, if redeemed more than six (6) months after the date of sale, plus the amount by which the purchase price exceeds the minimum bid on the real property plus five percent (5%) per annum interest on the amount by which the purchase price exceeds the minimum bid on the property. All taxes and special assessments upon the property paid by the purchaser subsequent to the sale, plus five percent (5%) per annum interest on those taxes and special assessments, will also be required to be paid to redeem such property.

In addition, IC 6-1.1-25-2 (e) states the total amount required for redemption may include the following costs incurred and paid by the purchaser or the purchaser's assignee or the county before redemption: (1) The attorney's fees and cost of giving notice under IC 6-1.1-25-4.5; (2) The costs of title search or examining and update the abstract of title for the tract or item of real property The period of redemption shall expire on Monday, September 21, 2020 for certificates sold in the tax sale. For certificates struck to the county, the period of redemption may expire Friday, January 17, 2020.

If the tract or item of real property is sold for an amount more than the minimum bid and the property is not redeemed, the owner of record of the property who is divested of ownership at the time the tax deed is issued may have a right to the tax sale surplus.

The Auditor and Treasurer specifically reserve the right to withhold from the sale any parcel which has been listed in error, or which otherwise becomes

ineligible for sale either prior to 09/19/2019 or during the duration of the sale. This notice of real property tax sale, and the tax sale itself are undertaken and will be conducted pursuant to the requirements of the laws of the State of Indiana which regulate the sale of land for delinquent taxes, pursuant to I.C. 6-1.1-24-1 et seq.

The County does not warrant the accuracy of the street address or common description of the property, and a misstatement in the key number or street address does not invalidate an otherwise valid sale.

Minimum bid amounts are prescribed by law and are subject to change prior to the auction date.

Pursuant to IC 6-1.1-24-3(e), property descriptions may be omitted for properties appearing on the certified list in consecutive years. A complete property list may be obtained at www.sriservices.com or in an alternative form

upon request. Dated: 08/21/2019

Registration For Bidding On the Tax Sale:

If you are interested in bidding on the tax sale for an Indiana county, you may register online at http://legacy.sri-taxsale.com/Tax/Indiana/Registration/. This registration is good for all counties that SRI services. You need to register only once for all counties. Make sure to bring the completed form with you to each sale. This will speed up the registration process for you the morning of the sale. If you do not have access to a computer with internet service you may register the morning of the sale.

Please arrive the morning of the tax sale at least 30 minutes before the beginning time to be assured you will receive your bid number before the start of the sale.

Please bring your registration form and W9 form with you the morning of the

A reasoning our registration on these forms from the registration web site. Pursuant to IC 6-1.1-24-5.1 a business entity that seeks to registre to bid at the Hamilton County Tax Sale must provide a certificate of good standing or proof of registration in accordance with IC 5-23 from the Secretary of State to the Hamilton County Treasurer. 291900001 01-01-13-00-00-020.003 \$332.30 Crail, Ray W & Christie R

Acreage 11.60, Section 13, Township 20, Range 3 0 E 271st St 291900002 01-01-22-04-02-016.000 \$3,521.96 Hill, Merle N & Jo Ann jtrs

Acreage .00, Section 22, Township 20, Range 3, BOXLEY 1ST, Lot 1 & 2, Block 5, Irregular Shape, Additional Legal Description: Pt Lot 5 Boxley 3rd 808 W

291900003 01-01-31-00-00-011.000 \$5,743.41 Childers, James & Monna Trustees James & Monna Childers Trust Acreage 9.08, Section 31, Township 20, Range 3 4160 W 241st St 291900004 01-05-04-00-00-029.000 \$5,269.22 Farmer, Stanton E 50% int,

Emily Sollars 25% int & Robert L Farmer Trustee of Trust fbo Zachary Neal & Victoria Sollars 25 % int Acreage 4.00, Section 4, Township 19, Range 3 2320 W 226th St

291900042 06-02-01-01-11-008.001 \$1,117.89 Hicks, Crystal Trustee fbo Derek Hicks Acreage .23, Section 1, Township 20, Range 4 250 S Walnut St 291900045 07-03-10-00-00-008.000 \$3,013.20 Shaw, Leo T Jr & Janet K

Acreage 1.30, Section 10, Township 20, Range 5 12735 E 281st St 291900046 07-03-11-00-00-011.000 \$4,394.13 A Home Please LLC Acreage

1.70, Section 11, Township 20, Range 5 13045 E 281st St 291900047 07-03-14-00-00-013.000 \$12,370.73 Newby & Heinzman & Shaw Homestead LLC Acreage 86.16, Section 14, Township 20, Range 5 13030 E 266th St

291900050 07-04-08-01-01-006.000 \$3,833.92 A Home Please LLC Acreage 56, Section 8, Township 20, Range 6 16160 E 281st St 291900051 07-04-08-01-01-006.002 \$456.59 A Home Please LLC Acreage

.56, Section 8, Township 20, Range 6 0 E 281st St

.56, Section 8, Township 20, Range 6 0 E 281st St 291900053 07-04-19-00-00-004.002 \$6,309.90 A Home Please LLC Acreage
.83, Section 19, Township 20, Range 6 15725 E 266th St 291900054 07-07-02-00-00-013.002 \$3,695.39 Pfeiffer, Michelle Acreage
2.00, Section 2, Township 19, Range 5 13023 Strawtown Ave 291900056 07-07-03-04-05-012.000 \$2,104.36 Nance, Jessie L Acreage .00, Section 3, Township 19, Range 5, STRAWTOWN ORIGINAL, Lot 5, Block 4, Irregular Shape 12660 Woodville St 291900057 07-07-11-00-00-002.000 \$1,164.89 Franklin, Mitchell P Attn: Helen Does Acreage 2, 33. Section 11, Township 19, Range 5,0

Helen Doss Acreage 2.33, Section 11, Township 19, Range 5 O Craig Ave 291900058 08-05-14-03-02-018.001 \$576.81 Hutchens, Anthony W &

Roseanne S Acreage .03, Section 14, Township 19, Range 3 0 Roberts Dr 291900059 08-05-28-00-00-001.000 \$6,212.67 Brown, Diana L Trustee of

Fern E Firestone Trust for Charles Cody McNeely Attn: Mark Rutherford Acreage 16.21, Section 28, Township 19, Range 3 2302 W 193rd St 291900060 08-09-06-00-0013.000 \$3,769.58 Rose, John M Acreage 11.00,

Section 6. Township 18. Range 3 3811 W State Road 32 291900061 08-10-06-00-00-005.000 \$637.96 Newby, Richard E & Edna D

Acreage 5.22, Section 6, Township 18, Range 4 0 E Main St 291900062 08-05-31-04-04-001.000 \$865.82 Stalanaker, Charles H Acreage

291900062 08-05-31-04-04-001.000 5805.82 Statanaker, Charles In Acreage .00, Section 31, Township 19, Range 3, JOLIETVILLE, Lot 7 4015 Madison St 291900063 08-05-31-04-04-002.000 \$856.22 Mendell, Ruby E Randall Attn: Charles Stalanaker Acreage .14, Section 31, Township 19, Range 3, JOLIETVILLE, Additional Legal Description: Adams Street 0 Madison St 291900064 08-05-31-04-04-007.000 \$4,692.05 C&S Sandblasting Acreage .00, Section 31, Township 19, Range 3, JOLIETVILLE, Lot 14 & 13 4016 Jefferson St

291900065 08-05-31-04-04-008.000 \$369.23 Stalanaker, Charles H Acreage 00, Section 31, Township 19, Range 3, Vacated: Alley 0 Madison St 291900066 08-05-33-03-002.000 \$5,239.38 Stalanaker, Charles H Jr

Acreage 1.30, Section 33, Township 19, Range 3 17642 Commercial St 291900068 08-05-33-03-005.000 \$5,132.07 Stalanaker, Charles H Acreage .69, Section 33, Township 19, Range 3, EAGLETOWN, Lot 12, Irregular Shape, Additional Legal Description: Lot 44 Elijah Davis Sec 2 (EAGLETOWN) 17620 Commercial St Commercial St

291900069 08-05-33-03-008.000 \$6,733.83 Stalanaker, Charles H Jr Acreage .00, Section 33, Township 19, Range 3, EAGLETOWN, Lot 7 2022 W State Road 32

291900070 08-05-33-03-03-009.000 \$790.31 Stalanaker, Charles H Jr Acreage .00, Section 33, Township 19, Range 3, EAGLETOWN, Lot 8 2024 W State Road 32

291900072 08-09-14-03-03-020.000 \$7,590.57 Balchik, Thomas J & Brenda L Acreage .56, Section 14, Township 18, Range 3, VILLAGE FARMS, Section 7, 291900073 08-09-15-00-20-104.000 \$15,683.50 Roberts, John T Acreage

17, Section 15, Township 18, Range 3, CENTENNIAL SOUTH, Lot 104 1316 Somerville Dr

291900074 08-10-06-00-005.102 \$372.54 Newby, Richard E & Edna D Acreage 1.75, Section 6, Township 18, Range 4 0 E Main St 291900075 08-10-06-00-013.000 \$75,534.85 Peacock Carey LLC Acreage

Section 6, Township 18, Range 4 0 Carey Rd 291900076 08-10-17-00-23-004.000 \$19,856.50 Gonzalez, Adam Acreage
 Section 17, Township 18, Range 4, WATERFORD AT THE BRIDGEWATER CLUB, Lot 4, Irregular Shape 3629 Oak Hollow Ct 291900077 08-10-18-04-03-005.000 \$3,630.25 Churchward, Bart M Acreage

.14, Section 18, Township 18, Range 4, VILLAGE PARK ESTATES, Section 2, Lot 35 3138 Village Park North Dr

291900078 09-05-36-04-05-013 000 \$2,414.45 Sidery, David N & Pamala A Acreage .00, Section 36, Township 19, Range 3, NEWBY'S WESTFIELD HEIGHTS, Section 2, Lot 66 222 Highwood Dr 291900079 09-05-36-04-07-012.000 \$4,849,08 Douglass, Andrew L &

LouAnne h&w Acreage .00, Section 36, Township 19, Range 3 345 N Union St 09-05-36-04-07-012.000 and 09-05-36-04-07-014.000 are to be sold and redeemed together. 291900080 09-05-36-04-07-014.000 \$837.34 Douglass, Andrew L &

LouAnne h&w Acreage .00, Section 36, Township 19, Range 3, BOWMAN, Lot Pt 8 345 N Union St 09-05-36-04-07-012.000 and 09-05-36-04-07-014.000 are to 291900081 09-06-31-00-00-017.104 \$300.18 Louderback, Karen & Joseph

Shaulis h&w 51% & Lana Louderback Fritts 49% tc Acreage .05, Section 31, Township 19, Range 4, HART COMMERCIAL PARK, Block Pt A 0 E Main St 291900082 09-06-31-01-05-035.000 \$3,299.80 Miller, Christopher J Acreage

20, Section 31, Township 19, Range 4, HARVEST MEADOWS, Section 1, Lot 112 18432 Harvest Meadows Dr E 291900083 09-06-31-03-04-037.000 \$5,328.36 Ahern, John E Sr & Bettieann

Acreage .00, Section 31, Township 19, Range 4, WESTFIELD ORIGINAL, Lot Pt 3 108 N Union St

291900086 09-10-07-03-01-021.000 \$6,779.46 Ahern, John E & Bettie Ann Acreage .55, Section 7, Township 18, Range 4, COOL CREEK CIRCLE, Replat Information: Replat, Lot 1 1911 E 161st St 291900089 10-07-16-01-04-023.000 \$341.84 Griffith, Hobilee & Beverly

Acreage .00, Section 16, Township 19, Range 5, RIVERWOOD, Lot PT 179 179

Tippecanoe Dr 291900090 10-07-16-02-02-024.000 \$2,778.68 Portman, Jay Michael Acreage .00, Section 16, Township 19, Range 5, RIVERWOOD, Lot 131 & 130 130 Hiawatha Dr

291900091 10-07-16-02-03-009.000 \$3,365.30 Rees, David F Acreage .00, Section 16, Township 19, Range 5, RIVERWOOD, Lot 240 & 196 240 Riverwood Dr

291900092 10-07-16-02-03-014.000 \$321.24 Antonson, Harold C Acreage 0.0, Section 16, Township 19, Range 5, RIVERWOOD, Lot 243 0 Riverwood R 291900093 10-07-16-02-03-034.000 \$2,837.61 Gordon, Betty Lou Acreage 57, Section 16, Township 19, Range 5, RIVERWOOD, Lot 185, 184, 183, 182 &

181 185 Tippecanoe Dr 291900095 10-10-02-00-00-029.000 \$2,867.71 Crecelius, Don Kevin &

rause Edward Crecelius tc Acreage 1.00, Section 2, Township 18, Rang

Lot 75 1370 Holland St

291900140 12-08-19-00-00-003.001 \$6,125.34 Woods, Patricia R Acreage 72.93, Section 19, Township 19, Range 6 0 E 216th St 291900142 12-11-01-03-02-010.000 \$339.24 Dubbeld, Heath Acreage .02,

Section 1, Township 18, Range 5, CLARKSVILLE ORIGINAL, Lot Pt 18 0 E State Road 38

Α7

291900143 12-12-17-00-00-007.001 \$2.521.30 Green, Charles S & Carla S jtrs Acreage 9.99, Section 17, Township 18, Range 6 1509 Atlantic Rd 291900145 13-11-20-00-00-011.000 \$7,655.85 Hussain, Ashfaq & Azra

Acreage 2.00, Section 20, Township 18, Range 5 10834 E 141st St 291900146 13-11-28-00-00-044.000 \$1,026.96 Patibandla, Smitha Acreage

.86, Section 28, Township 18, Range 5 0 E 131st St
 .291900148 13-16-06-04-01-052.000 \$588.80 Patibandla, Smitha Acreage .00,
 Section 6, Township 17, Range 6, LUXHAVEN AMENDED, Section 1, Lot 52,

Irregular Shape 15461 Meith St 291900150 19-11-28-00-00-025.001 \$4,923.91 Patibandla, Smitha Acreage

4.75, Section 28, Township 18, Range 5 0 E 131st St 291900151 14-10-25-01-05-024.000 \$2,715.52 Dellen, Michael J & Robbin E

Acreage .00, Section 25, Township 18, Range 4, LYNNWOOD HILLS, Lot 157 & Pt 156 13275 Allisonville Rd

291900153 14-141-2-00-02-003.000 \$5,366.39 Donaldsons Corporation An Ind Corp Acreage .10, Section 12, Township 17, Range 4, LOMA INDUSTRIAL PARK II, Lot Pt 13 0 Loma Ct 291900155 15-10-25-00-03-016.000 \$5,619.97 Danielson, Lisa & John Doane

Acreage .28, Section 25, Township 18, Range 4, LANTERN FARMS, Section 1, Lot 39 8624 Lantern Farms Dr

291900157 15-10-36-01-08-022.000 \$7,094.24 Lawson, David R & Audrey J Acreage 0.0, Section 36, Township 18, Range 4, SUNBLEST FARMS, Section 2B, Lot 201, Irregular Shape 111 Apple Tree Ct 291900158 15-11-19-00-01-007.000 \$5,048.07 Williams, Betty Jo Acreage

.33, Section 19, Township 18, Range 5, HARRISON GREEN, Section 1, Lot 102 13886 Wabash Dr

29190015 9 15-11-19-00-01-060.000 \$3,618.94 Tutwiler, Edgar M IV Acreage .26, Section 19, Township 18, Range 5, HARRISON GREEN, Section 1, Lot 49 8974 Wooster Ct

291900161 15-14-01-03-05-034.000 \$8,641.70 Semesky, Theodore Jr Acreage .25, Section 1, Township 17, Range 4, BERKLEY GROVE, Section 3, Lot 199 10651 Misty Hollow Ln

291900162 15-14-02-00-03-002.000 \$10,086.86 Middlekauff, Laura J Acreage 30, Section 2, Township 17, Range 4, HICKORY WOODS, Phase 3, Lot 62 11282 Hickory Woods Dr

291900163 15-14-02-02-04-004.019 \$2,199.38 Schofner, Nancy Acreage .00, Section 2, Township 17, Range 4, CONNER CREEK, Replat Information: Replat Block D, Block J, Pt Block C, Lot 139 601 Conner Creek Dr

291900164 15-14-10-00-05-001.006 \$4,983.59 Golden Star Promotions Attn: Aboubacar Sissoko Acreage .00, Section 10, Township 17, Range 4, CEDAR COVE, Square Feet (condo) 1,150.00, Section 5, Lot 66, Block W 5958 Highgate Cir E

291900165 15-14-12-00-05-002.000 \$961.35 North By Northeast Land Ptnrs Attn: Logan Limited Acreage 2.47, Section 12, Township 17, Range 4, NORTH BY NORTHEAST BUSINESS PARK, Block Pt D 0 Carney Dr 291900168 16-09-25-01-02-020.000 \$5,689.96 Kane, Teresa Ann Acreage .00,

Section 25, Township 18, Range 3, CHRISTIES THORNHURST, Section 1, Lot 6 764 W Main St

291900169 16-09-26-00-01-032.000 \$5,610.07 Ballou, Karen M Trustee

of Karen M Ballou Trust Acreage .45, Section 26, Township 18, Range 3, WESTPARK AT SPRINGMILL, Section 1, Lot 15 12815 Fleetwood Dr S 291900172 16-10-21-00-04-004.000 \$177.66 Langston, Robert C dba

Langston Construction Company Acreage 4.58, Section 21, Township 18, Range 4, WOODFIELD, Section A 0 Woodfield Dr N

4, WOODFIELD, Section A 0 Woodened Dr N 291900173 16-10-23-00-01-017.000 \$4,491.81 Hutter, Nancy J Acreage .25, Section 23, Township 18, Range 4, LOST OAKS AT HAVERSTICK, Section 2-A, Lot 142, Irregular Shape 5872 Lost Oaks Dr 291900175 16-10-30-05-06-048.000 \$9,809.11 Maple Family LLC Acreage

.00, Section 30, Township 18, Range 4, CONCORD VILLAGE, Section 4, Lot 103 17 Concord Ct

291900176 16-10-30-04-04-007.000 \$7,536.14 Mitchell, Charles F Jr & Mary C Acreage .00, Section 30, Township 18, Range 4, CARMEL MEADOWS, Section 2, Lot 49, Irregular Shape 133 Carlin Dr 291900177 16-10-32-00-00-012.001 \$123,955.76 Brookshire First Mortgage

LLC Acreage .03, Section 32, Township 18, Range 4 0 E 126th St 291900179 16-10-32-03-06-017.000 \$18,088.15 Baker, James A & Jeannine L Acreage .40, Section 32, Township 18, Range 4, BRADFORD PLACE, Lot 17 11644 Bradford Pl 291900181 16-14-05-02-04-027.000 \$4,984.33 Williams, Sue E Acreage .00, Section 5, Township 17, Range 4, WOODLAND GREEN, Section 2, Lot 120

291900182 16-14-06-02-07-001.000 \$15,109.48 Morgan, Brian M Acreage

291900183 16-14-06-04-09-009.000 \$10,242.48 Marburger, Kimberly K Acreage .00, Section 6, Township 17, Range 4, KEYSTONE WOODS, Section 1,

.00, Section 6, Township 17, Range 4, WOODLAND SPRINGS, Section 1, Lot 27 27 Lakeshore Ct

Lot 12, Irregular Shape 10907 Pleasant View Dr 291900184 16-14-07-02-05-001.000 \$21,250.97 Calhoun, Matthew Trustee

251900105 To 1400 702-05-001 000 \$21,250.77 Calmedia, Matthew Takee of Jean Gross Trust floo Douglas Marvin Gross Attn: Douglas Gross Acreage 49, Section 7, Township 17, Range 4, MILLBROOK, Lot 1 10590 Brookview Dr 291900185 17-09-20-00-09-017.000 \$8,227.49 Ahn, Soong Acreage 29, Section 20, Township 18, Range 3, LAKESIDE PARK, Section 4, Lot 122 2662 Unothermost Bark De N.

291900187 17-09-23-00-00-004.201 \$295.50 Elliott Wright Group LLC Acreage .01, Section 23, Township 18, Range 3 0 Village Dr N 291900188 17-09-23-02-07-004.000 \$3,708.50 Shukla Brothers Trust

Agreement Number One Acreage .00, Section 23, Township 18, Range 3, VILLAGE OF MT CARMEL, Section 7, Lot 180 14283 Adios Pass 291900191 17-09-28-00-47-100.000 \$1,417.56 Patel, Artiben N & Rashmiben N jtrs Acreage .00, Section 28, Township 18, Range 3, WENTWORTH AT

WESTCLAY CONDO, Square Feet (condo) 1,211.00, Building 11, Unit 3A, % of Common Area 12880 University Cres, Unit 3A 291900192 17-09-28-00-47-247.000 \$247.72 West Clay LLC Acreage .00, Section 28, Township 18, Range 3, WENTWORTH AT WESTCLAY

.00, section 26, township 18, kalge 3, wENT WORTH AT WESTCLAT CONDO, Square Feet (condo) 204.00, Building A, % of Common Area, Garage: G61 0 Tradd St 17-09-28-00-47-247.000, 17-09-28-00-47-248.000, 17-09-28-00-47-249.000, 17-09-28-00-47-250.000, 17-09-28-00-47-251.000, 17-09-28-00-47-252.000, 17-09-28-00-47-253.000, 17-09-28-00-47-254.000, 17-09-28-00-47-255.000, 17-09-28-00-47-250.000, 17-09-28-00-47-257.000, 17-09-28-00-47-258.000, 17-09-28-00-47-250.000, 17-09-28-00-47-250.000, 17-09-28-00-47-258.000, 17-09-28-00-47-250.000, 17-09-28-00-47-260.000, 17-09-28-00-47-258.000, 17-09-28-00-47-250.000, 17-09-28-00-47-260.000,

11116 Wood Ct

Heathermoor Park Dr N

291900005 01-05-12-00-00-012.000 \$8,367.19 Duncan, David G Acreage 1.00, Section 12, Township 19, Range 3 1611 E 226th St

291900006 02-01-31-02-04-017.000 \$7,724.74 Osiris Opportunity Fund LLC Acreage .00, Section 31, Township 20, Range 3, BOXLEY ORG/SHERIDAN, Lot 3, Block 2 102 S California St

291900007 02-01-31-04-04-018 000 \$1 115 97 Knochel Sean C & Tyra T mc it Acreage .00, Section 31, Township 20, Range 3, THISTLETHWAITE PARK, Lot Pt 54, Irregular Shape 304 Elm Ave

291900008 02-01-31-04-05-018.000 \$7,416.24 DMI Consulting Inc Acreage .00, Section 31, Township 20, Range 3, THISTLETHWAITE PARK, Lot 102 607 S Hamilton Ave

291900009 02-01-32-03-05-005.000 \$4,427.96 Palomino, Jesus Acreage .00. ection 32, Township 20, Range 3, SQUIRE OWENS 3RD ADDITION, Section 3. Lot 5 502 4th St

291900010 02-01-32-03-16-004.000 \$2,937.91 Wiselogle, Blake R & Barry D Wiselogle jtrs Acreage .00, Section 32, Township 20, Range 3, HIGBEE SEC 1, Lot Pt 2, Block 7, Irregular Shape 200 3rd St

291900011 02-05-05-01-02-008.000 \$1.314.93 Faucett, Rickey E Acreage .00. Section 5, Township 19, Range 3, SHERIDAN GLASS, Lot 28 1015 S Malott Ave

291900013 03-02-22-00-00-017.002 \$3,483.42 Williams, Frank E & Cecilia Burdette Jt/Rs Acreage 5.50, Section 22, Township 20, Range 4 0 E 256th St 291900014 03-02-23-00-00-008.002 \$2,422.81 Rollins, Dale W & Karol J

Acreage 14.80, Section 23, Township 20, Range 4 7445 E 261st St 291900015 03-06-07-00-002.000 \$5,128.51 New Harmony Holdings LLC

Acreage 20.00, Section 7, Township 19, Range 4 1955 E 226th St 291900016 03-06-11-01-03-011.000 \$496.54 Lanoir Development Company Inc Acreage 1.85, Section 11, Township 19, Range 4, CALUMET FARMS,

Common Area Common Area o Sweetgrass Ln 291900017 03-06-11-01-03-012.000 \$451.24 Lanoir Development Company Inc Acreage .22, Section 11, Township 19, Range 4, CALUMET FARMS,

Common Area Comon Area park 0 Sweetgrass Ln 291900018 04-02-13-03-06-005.000 \$848.13 Smith, Melissa A & Joshua W Acreage .00, Section 13, Township 20, Range 4, A E MARTZ, Section 2, Lot 3

291900019 04-02-24-01-02-022.000 \$5,719.06 Rodriguez, Arnold Acreage , Section 24, Township 20, Range 4, MOSES & MARTZ, Lot Pt 8, Block 5 208 W South St

291900020 04-02-24-02-01-020.000 \$4,730.76 A Home Please LLC Acreage 00, Section 24, Township 20, Range 4, SHAFFER, Lot 8, Block 1 209 E Main St 291900021 04-02-24-02-032.000 \$4,615.47 A Home Please LLC Acreage

.00, Section 24, Township 20, Range 4, ARCADIA LAND & IMPROVEMENT CO, Lot 22 107 Shaffer St

291900022 04-02-24-02-03-041.000 \$4.439.87 Cov. Gene T II & Cathleen M te Acreage .00, Section 24, Township 20, Range 4, ARCADIA LAND & IMPROVEMENT CO, Lot 52, Pt 54 & 53 502 E Hamilton Ave

291900024 04-02-24-02-12-014.000 \$705.93 Melson, Earl W & Jerri h&w Acreage .18, Section 24, Township 20, Range 4, CARTERS, Lot Pt 1 & Pt 2 202

291900025 04-02-24-02-13-005.000 \$1,218.81 Williams, Mary R Acreage .00,

Section 24, Township 20, Range 4 301 E South St 291900026 04-02-24-02-14-011.000 \$3,008.37 A Home Please LLC Acreage .00, Section 24, Township 20, Range 4, KAUFFMAN, Lot 1, Block 1 107 E South St

291900027 04-02-24-02-14-012.000 \$595.35 A Home Please LLC Acreage .00, Section 24, Township 20, Range 4, KAUFFMAN, Lot 8, Block 1 0 S East St 291900028 05-02-36-03-01-051.000 \$518.26 First National Acceptance

Company Acreage .10, Section 36, Township 20, Range 4, HIDDEN BAY Section 1, Lot 12 12 Morse Ct

291900029 05-02-36-03-01-075.000 \$740.12 Harville, David Jr Acreage .10, Section 36, Township 20, Range 4, HIDDEN BAY, Section 1, Lot 72 72 Cove Ct 291900030 05-02-36-03-02-023.000 \$2.244.70 Sliwa. Gavla & Alisia Turner

tc Acreage .35, Section 36, Township 20, Range 4, HIDDEN BAY, Section 2, Lot 107 & Pt 108 107 Cottonwood Dr

291900032 05-02-36-03-03-011.000 \$867.37 Foulkrod, Charles Acreage .19 Section 36, Township 20, Range 4, HIDDEN BAY, Section 3, Lot 169 169 Sierra Dr

291900033 05-02-36-03-03-043.000 \$3.294.61 Stalanaker. Charles H Jr creage .18, Section 36, Township 20, Range 4, HIDDEN BAY, Section 3, Lot 133 133 Sunset Ct

291900034 05-03-31-03-02-004.000 \$2,806.90 Douglas, Dakres Pearl Acreage .00, Section 31, Township 20, Range 5, FLANAGAN'S ADDITION, Lot 5 280 N Harrison St

291900035 05-03-31-03-02-014.000 \$5.861.10 Rodriguez, Arnold & Sylvia Acreage .00, Section 31, Township 20, Range 5, DEAKYNE'S ADD, Section 1, Lot 6 59 E Cass St

291900036 05-06-01-02-03-025.000 \$5,005.50 A Home Please LLC Acreage .00, Section 1, Township 19, Range 4, WASHINGTON GLASS, Lot 230 370 Washington Ave

291900037 05-06-01-02-05-034.000 \$9.464.96 Sliwa, Gavla Acreage .00. ection 1, Township 19, Range 4, J D COTTINGHAM/CICERO, Lot 5 & Pt 6, Block 2 50 W Buckeye St

291900038 05-06-12-03-01-001.000 \$3,550.55 Masters, Timothy L & Barbara E Acreage .37, Section 12, Township 19, Range 4, CICERO SHORES, Section 10, Lot 490, Additional Legal Description: 1/89 int Block H 2533 Sheridan Ct

291900039 05-07-06-01-02-023.000 \$3.987.00 Ream. Michael W & Rebecca C h&w Acreage .00, Section 6, Township 19, Range 5, J J HARRISON 3RD, Lot Pt 30. Pt 28 & 29 350 Harrison St

291900040 05-07-06-01-03-010.000 \$3,955.12 A Home Please LLC Acre 16, Section 6, Township 19, Range 5, JOHN HARRISON 2ND, Lot Pt 8 170 E Buckeye S

291900041 06-02-01-01-07-016.000 \$1,502.49 Klema, Joshua T & Misty D Warren jtrs Acreage .00, Section 1, Township 20, Range 4, WALTON'S 2ND & ATL IMP CO 1ST. Lot 4. Block 14 535 S Broadway St

16995 Cherry Tree Rd

291900096 10-10-11-00-00-021.001 \$13,114.48 Stewart, Phillip L Acreage

1.79, Section 11, Township 18, Range 4 7875 E 160th St 291900097 10-11-08-00-005.003 \$423.04 Ashpaugh, William E Acreage .01. Section 8, Township 18, Range 5 0 Little Eagle Dr

291900100 10-07-28-00-12-029.000 \$80,616.71 Lipscomb, Rick H Acreage .22, Section 28, Township 19, Range 5, ROUDEBUSH FARMS, Section 4, Lot

 Ioriana J., Tomana J., Kango S., Kooba S., Tabasa T., Tanana, Section 12, 19570 Forsythe Dr 291900102 10-11-08-00-00-005.303 \$677.59 Ashpaugh, William E Acreage 36, Section 8, Township 18, Range 5 0 Little Eagle Dr 291900103 10-11-17-00-14-064.000 \$3,402.72 Esquivel, Marco Antonio

Olvera Acreage .12, Section 17, Township 18, Range 5, BRIGHTON KNOLL, Section 1, Lot 64 15544 Landsbrook Run E

291900104 11-06-15-00-09-038.000 \$3,658.47 Lorenz, Constance Joan Rev Trust Acreage .00, Section 15, Township 19, Range 4, VILLAS ON MORSE AKE, Square Feet (condo) 1,283.00, Building 1, Phase 1, Unit 408, % of Common Area 20971 Shoreline Ct. Unit 408

291900105 11-06-16-00-08-008.001 \$339.32 Touponce, Michael A St Acreage .02, Section 16, Township 19, Range 4, HARBOUR WOODS, Replat Information: Lot 8 Block A, Section 1, Block A 0 Buck Dr 291900106 11-06-23-02-03-001.000 \$229.41 Crystal Lake Homeowners

Assoc Inc Attn: Heather Whalen Acreage 7.08, Section 23, Township 19, Range 4, CRYSTAL LAKE, Replat Information: Replat, Common Area Pt Common Area 0 Dakota Dr

291900107 11-06-23-02-03-002.000 \$228.26 Crystal Lake Homeowners ssoc Inc Attn: Heather Whalen Acreage .09, Section 23, Township 19, Range 4 CRYSTAL LAKE, Replat Information: Replat, Section A 0 Dakota Dr

291900108 11-06-23-04-06-027.001 \$915.05 Nichol, John B & John A Dellon Jr, & Earnest D Gutting Acreage .00, Section 23, Township 19, Range 4, HARBOR VIEW, Lot Pt 27 0 Dixon C

291900109 11-06-23-04-06-037.001 \$915.05 Nichol, John B & John A Dellon Jr & Earnest D Gutting Acreage. 00, Section 23, Township 19, Range 4, HARBOR VIEW, Lot Pt 22, Pt 24, Pt 23, Pt 26 & Pt CA 1 0 Tahoe Cir

291900110 11-06-26-03-01-008.000 \$9,400.60 Brooks, James Acreage .50 Section 26, Township 19, Range 4, SOUTH HARBOUR, Section 10, Lot 537 511 South Harbour Dr

291900111 11-06-27-00-02-091.000 \$10,000.94 Miller, Kenneth J Acreage .21, Section 27, Township 19, Range 4, MILL GROVE, Section 1, Lot 91, Irregular Shape 5945 Mill Oak Dr

291900112 11-06-27-00-10-004.000 \$4,931.46 Hauck, Lauranne Acreage 17, Section 27, Township 19, Range 4, MILL GROVE, Section 5, Lot 259 5926

291900113 11-06-33-00-09-005.000 \$293.76 Pebble Brook Village LLC Attn: Rbt Warstler, Young & Warstler Acreage. 13, Section 33, Township 19, Range 4, PEBBLE BROOK VILLAGE, Common Area 1 0 Village Center Dr

291900114 11-06-35-00-09-001.000 \$6,434.88 Morris, Daphane Acre .24, Section 35, Township 19, Range 4, CREEKS EDGE AT OAKMONT, Lot 1, Irregular Shape 17713 Oak Edge Čir

291900116 11-06-36-02-03-006.000 \$1,843.17 Arroyo, Gilberto Acreage .00, Section 36, Township 19, Range 4, GARVER'S VILLAGE, Lot Pt 4, Pt 5 & Pt 6 326 Park St

291900117 11-07-29-00-09-022.000 \$4,584.48 Cox, Nicholas R Acreage .17, Section 29, Township 19, Range 5, MEADOWS GLEN, Section 3, Lot 80 10390 Cerulean D

291900119 11-07-31-10-04-006.000 \$8,262.98 A Home Please LLC Acreage .00, Section 31, Township 19, Range 5, JONATHAN EVANS 2ND, Lot Pt 3, Block 8 1299 Grant St

291900121 11-07-31-17-07-007.800 \$164,009.77 Thomas Dental Lab Ind Acreage .00, Section 31, Township 19, Range 5, NOBLESVILLE ORIGINAL PLAT, Lot Pt 3, Block 15, Floor: 3RD 837 Conner St 291900122 11-10-01-02-02-010.000 \$3,663.39 Whipple, Randall L & Melissa

S Acreage .00, Section 1, Township 18, Range 4, R L WILSON, Lot 4 623 Cherry St

291900123 11-10-01-02-06-009.000 \$3,207.11 1747 Investments Inc Acreag .00, Section 1, Township 18, Range 4, RIVER PARK, Lot 11, Block 4 576 Walnut

291900124 11-10-01-02-07-006.000 \$8,007.52 A Home Please LLC Acreage .00, Section 1, Township 18, Range 4, RIVER PARK, Lot 1, Block 3 593 Walnut St

291900125 11-10-01-02-18-028.000 \$4,016.21 Feltz, Julie Acreage .00, Section 1, Township 18, Range 4, RIVER PARK, Lot 10, Block 8 360 Walnut St

291900126 11-10-01-02-18-037.001 \$3,148.86 LES Properties LLC Acreage .00, Section 1, Township 18, Range 4, RIVER PARK, Lot Pt 7 & Pt 8, Block 9 620 Second St S

291900127 11-11-06-00-01-063.000 \$3,848.04 Messenger, Shawn Acreage .00, Section 6, Township 18, Range 5, STONEY CREEK VILLAGE, Section 1, Lot 63 16723 Aulton Dr

291900128 11-11-06-01-02-031.000 \$2,963.80 Yeary, Donnie R 50% & Estate of Doris Gaw 50% Acreage .00, Section 6, Township 18, Range 5, W S CHRISTIAN, Lot Pt 8 1338 Division St

291900129 11-11-06-01-09-006.000 \$6,420.51 Edwards, Frank B & Susan A Acreage .00, Section 6, Township 18, Range 5, ELWOOD WILSONS, Lot 1, Block 3 1209 Washington St

291900130 11-11-06-01-09-010.000 \$1,396.56 Capps, William B Jr Acreage .00, Section 6, Township 18, Range 5, ELWOOD WILSONS, Lot 5, Block 3 909 S 13th St

291900131 11-11-06-02-04-017.000 \$2,330.14 Patibandla, Smita Acreage .00, Section 6, Township 18, Range 5, CONRAD, Lot 8 & 9, Block 12 1945 Division

291900132 11-11-06-03-03-024.000 \$6,359.14 Felton, John E IV Acreage .19 Section 6, Township 18, Range 5, L HAYNES, Lot 2, Block 1 1036 S 10th St

291900133 11-11-06-03-11-035.000 \$5,740.19 Saylor, Granville & Neva Acreage .00, Section 6, Township 18, Range 5, SOUTHEASTERN ADDITION, 17-09-28-00-47-261.000, 17-09-28-00-47-262.000, 17-09-28-00-47-263.000, 17-09-28-00-47-264.000, 17-09-28-00-47-265.000, 17-09-28-00-47-266.000, 17-09-28-00-47-265.000, 17-09-28-00-47-266.000, 17-09-28-00-47-265.000, 17-09-28-00-47-266.000, 17-09-28-00-47-265.000, 17-09-28-00-47-265.000, 17-09-28-00-47-266.000, 17-09-28-00-47-265.000, 17-09-28-00-47-266.000, 17-09-28-00-47-265.000, 17-09-28-00-47-266.000, 17-09-28-00-47-265.000, 17-09-28-00-47-265.000, 17-09-28-00-47-266.000, 17-09-28-00-47-265.000, 17-09-28-00-47-266.000, 17-09-28-00-47-260.000, 17-09-28-00-47-260.000, 17-09-28-00-47-260.000, 17-09-28-00-47-260.000, 17-09-28-00-47-266.000, 17-09-28-00-47-260.000, 17-09-28-00-47-260.000, 17-09-28-00-47-260.000, 17-09-28-00-47-260.000, 17-09-28-00-47-260.000, 17-09-28-00-47-200, 17-09-28-00-47-200, 17-09-28-00-47-200, 17-09-28-00-47-200, 17-09-28-00-47-200, 17-09-28-00-47-200, 17-09-28-00-47-200, 17-09-28-00-47-200, 17-09-28-00-47-200, 17-09-200, 1 17-09-28-00-47-267 000 17-09-28-00-47-268 000 17-09-28-00-47-269 000 17-09-28-00-47-270.000, 17-09-28-00-47-271.000, 17-09-28-00-47-272.000, 17-09-28-00-47-273 000 17-09-28-00-47-274 000 17-09-28-00-47-275 000 17-09-28-00-47-276.000, 17-09-28-00-47-277.000, 17-09-28-00-47-278.000, 17-09-28-00-47-279.000 17-09-28-00-47-280.000 17-09-28-00-47-281.000 17-09-28-00-47-282.000, 17-09-28-00-47-283.000, and 17-09-28-00-47-284.000

are to be sold and redeemed together 291900193 17-09-28-00-47-248.000 \$228.26 West Clay LLC Acreage .00, Section 28, Township 18, Range 3, WENTWORTH AT WESTCLAY CONDO, Square Feet (condo) 204.00, Building A, % of Common Area, Garage: G62 0 Grenville St 17-09-28-00-47-247.000, 17-09-28-00-47-248.000, 17-09-28-00-47-249.000, 17-09-28-00-47-250.000, 17-09-28-00-47-251.000, 17-09-28-00-47-250.000, 17-09-28-00-47-250.000, 17-09-28-00-47-250.000, 17-09-28-00-47-200, 17-09-28-00-47-200, 17-09-28-00-47-200, 17-09-28-00-47-200, 17-09-28-00-47-200, 17-09-28-00-47-200, 17-09-28-00-47-200, 17-09-28-00-47-200, 17-09-28-00-47-200, 17-09-28-00-47-200, 17-09-28-00-47-200, 17-09-28-00-47-200, 17-09-28-00-47-200, 17-09-28-00-47-200, 17-09-28-00-47-200, 17-09-28-00-47-200, 17-09-28-00-47-200, 17-09-200, 17-09-200, 17-09-200, 17-09-200, 17-09-200, 17-09-200, 17-09-200, 17-09-200, 17-09-200, 17-09-200, 17-09-200, 1 17-09-28-00-47-255.000, 17-09-28-00-47-256.000, 17-09-28-00-47-257.000, 17-09-28-00-47-27.000, 17-09-28-00-47-27.000, 17-09-28-00-47-27.000, 17-09-28-00-47-27.000, 17-09-28-00-47-27.000, 17-09-28-00-47-27.000, 17-09-28-00-47-27.000, 17-09-28-00-47-27.000, 17-09-28-00-47-27.000, 17-09-28-00-47-27.000, 17-09-28-00-47-27.000, 17-09-28-00-47-27.000, 17-09-28-00-47-27.000, 17-09-28-00-47-27.000, 17-09-28-00-47-27.000, 17-09-27.000, 17-09-27.000, 17-09-27.000, 17-09-27.000, 17-09-27.000, 17-09-27.000, 17-09-27. 17-09-28-00-47-261.000, 17-09-28-00-47-262.000, 17-09-28-00-47-263.000, 17-09-28-00-47-263.000, 17-09-28-00-47-263.000, 17-09-28-00-47-265.000, 17-09-28-00-28-200, 17-09-28-00-28-200, 17-09-28-000, 17-09-28-200, 17-09-28-2 17-09-28-00-47-267.000, 17-09-28-00-47-268.000, 17-09-28-00-47-269.000, 17-09-28-00-47-270.000, 17-09-28-00-47-271.000, 17-09-28-00-47-272.000, 17-09-28-00-47-273.000, 17-09-28-00-47-274.000, 17-09-28-00-47-275.000, 17-09-28-00-47-276.000, 17-09-28-00-47-277.000, 17-09-28-00-47-278.000, 17-09-28-00-47-279.000, 17-09-28-00-47-280.000, 17-09-28-00-47-281.000 17-09-28-00-47-282.000, 17-09-28-00-47-283.000, and 17-09-28-00-47-284.000 are to be sold and redeemed together 291900194 17-09-28-00-47-249.000 \$228.26 West Clay LLC Acreage

.00, Section 28, Township 18, Range 3, WENTWORTH AT WESTCLAY CONDO, Square Feet (condo) 204.00, Building B, % of Common Area, Garage: G63 0 Grenville St 17-09-28-00-47-247.000, 17-09-28-00-47-248.000, 17-09-28-00-47-249.000, 17-09-28-00-47-250.000, 17-09-28-00-47-251.000, 17-09-28-00-47-252.000, 17-09-28-00-47-253.000, 17-09-28-00-47-254.000, 17-09-28-00-47-255.000, 17-09-28-00-47-250.000, 17-09-28-00-47-250.000, 17-09-28-00-47-250.000, 17-09-28-00-47-250.000, 17-09-28-00-47-250.000, 17-09-28-00-47-250.000, 17-09-28-00-200, 17-09-28-00-200, 17-09-28-00-200, 17-09-28-00-47-200, 17-09-28-00-47-200, 17-09-28-00-47-200, 17-09-28-00-47-200, 17-09-28-00-47-200, 17-09-28-00-47-200, 17-09-28-00-47-200, 17-09-28-00-47-200, 17-09-200 17-09-28-00-47-253.000, 17-09-28-00-47-250.000, 17-09-28-00-47-250.000, 17-09-28-00-47-250.000, 17-09-28-00-47-260.000, 17-00-28-00-47-260.000, 17-00-28-00-47-260.000, 17-00-47-260.000, 17-00-200, 7-09-28-00-47-264.000, 17-09-28-00-47-265.000, 17-09-28-00-47-266.000, 17-09-28-00-47-267.000, 17-09-28-00-47-268.000, 17-09-28-00-47-269.000, 17-09-28-00-47-276.000, 17-09-28-00-47-277.000, 17-09-28-00-47-278.000, 17-09-28-00-47-279.000, 17-09-28-00-47-280.000, 17-09-28-00-47-281.000, 17-09-28-00-47-282.000, 17-09-28-00-47-283.000, and 17-09-28-00-47-284.000

are to be sold and redeemed together 291900195 17-09-28-00-47-250.000 \$228.26 West Clay LLC Acreage .00, Section 28, Township 18, Range 3, WENTWORTH AT WESTCLAY CONDO, Square Feet (condo) 205.00, Building B, % of Common Area, Garage: G64 0 Grenville St 17-09-28-00-47-247.000, 17-09-28-00-47-248.000, 17-09-28-00-47-255.000, 17-09-28-00-47-256.000, 17-09-28-00-47-257.000, 17-09-28-00-47-27.000, 17-09-28-00-47-27.000, 17-09-28-00-47-27.000, 17-09-28-00-47-27.000, 17-09-28-00-47-27.000, 17-09-28-00-47-27.000, 17-09-28-00-47-27.000, 17-09-28-00-47-27.000, 17-09-28-00-47-27.000, 17-09-28-00-47-27.000, 17-09-28-00-47-27.000, 17-09-28-00-47-27.000, 17-09-28-00-47-27.000, 17-09-27.000, 17-09-27.000, 17-09-27.000, 17-09-27.000, 17-09-27.000, 17-09-27.000, 17-09-27.000, 17-09-27.000, 17-09-27.000, 17-09-27.000, 17-09-27.000, 17-09-27. 17-09-28-00-47-261.000, 17-09-28-00-47-262.000, 17-09-28-00-47-263.000, 17-09-28-00-47-264.000, 17-09-28-00-47-265.000, 17-09-28-00-47-266.000, 17-09-28-00-47-267.000, 17-09-28-00-47-268.000, 17-09-28-00-47-269.000, 17-09-28-00-47-270.000, 17-09-28-00-47-271.000, 17-09-28-00-47-272.000, 7-09-28-00-47-273.000, 17-09-28-00-47-274.000, 17-09-28-00-47-275.000, 17-09-28-00-47-276.000, 17-09-28-00-47-277.000, 17-09-28-00-47-278.000, 17-09-28-00-47-279.000, 17-09-28-00-47-280.000, 17-09-28-00-47-281.000 17-09-28-00-47-282.000, 17-09-28-00-47-283.000, and 17-09-28-00-47-284.000 are to be sold and redeemed together

291900196 17-09-28-00-47-251.000 \$228.26 West Clay LLC Acreage 00, Section 28, Township 18, Range 3, WENTWORTH AT WESTCLAY CONDO, Square Feet (condo) 205.00, Building B, % of Common Area Garage: G65 0 Grenville St 17-09-28-00-47-247.000, 17-09-28-00-47-248.000, 17-09-28-00-47-249.000, 17-09-28-00-47-250.000, 17-09-28-00-47-251.000, 17-09-28-00-47-252.000, 17-09-28-00-47-253.000, 17-09-28-00-47-254.000, 17-09-28-00-47-255.000, 17-09-28-00-47-250.000, 17-09-28-00-47-250.000, 17-09-28-00-47-250.000, 17-09-28-00-47-250.000, 17-09-28-00-47-250.000, 17-09-28-00-47-250.000, 17-09-28-00-200, 17-09-28-00-200, 17-09-28-00-200, 17-09-28-00-47-200, 17-09-28-00-47-200, 17-09-28-00-47-200, 17-09-28-00-47-200, 17-09-28-00-47-200, 17-09-28-00-47-200, 17-09-28-00-47-200, 17-09-28-00-47-200, 17-09-200 7-09-28-00-47-258.000, 17-09-28-00-47-259.000, 17-09-28-00-47-260.000, 17-09-28-00-47-261.000, 17-09-28-00-47-262.000, 17-09-28-00-47-263.000, 17-09-28-00-47-264.000, 17-09-28-00-47-265.000, 17-09-28-00-47-266.000, 17-09-28-00-47-267.000, 17-09-28-00-47-268.000, 17-09-28-00-47-269.000, 7-09-28-00-47-270.000, 17-09-28-00-47-271.000, 17-09-28-00-47-272.000, 17-09-28-00-47-273.000, 17-09-28-00-47-274.000, 17-09-28-00-47-275.000, 17-09-28-00-47-276.000, 17-09-28-00-47-277.000, 17-09-28-00-47-278.0000, 17-09-28-00-47-278.0000, 17-09-28-00-47-278.0000, 17-09-28-00-47-281.0000, 17-09-28-00-47-280.0000 17-09-28-00-47-282.000, 17-09-28-00-47-283.000, and 17-09-28-00-47-284.000

are to be sold and redeemed together 291900197 17-09-28-00-47-252.000 \$228.26 West Clay LLC Acreage .00, Section 28, Township 18, Range 3, WENTWORTH AT WESTCLAY CONDO, Square Feet (condo) 204.00, Building B, % of Common Area, Garage: G66 0 Grenville St 17-09-28-00-47-247.000, 17-09-28-00-47-248.000, 17-09-28-00-47-255.000, 17-09-28-00-47-256.000, 17-09-28-00-47-257.000, 17-09-28-00-47-258.000, 17-09-28-00-47-259.000, 17-09-28-00-47-260.000, 17-09-28-00-47-261.000, 17-09-28-00-47-262.000, 17-09-28-00-47-263.000, 17-09-28-00-47-264.000, 17-09-28-00-47-265.000, 17-09-28-00-47-266.000, 7-09-28-00-47-267.000, 17-09-28-00-47-268.000, 17-09-28-00-47-269.000, 17-09-28-00-47-270.000, 17-09-28-00-47-271.000, 17-09-28-00-47-272.000, 17-09-28-00-47-273.000, 17-09-28-00-47-274.000, 17-09-28-00-47-275.000, 17-09-28-00-28-200, 17-09-28-00-28-200, 17-09-28-200, 17-09-28-200, 17-09-28-2 17-09-28-00-47-279.000, 17-09-28-00-47-280.000, 17-09-28-00-47-281.000 17-09-28-00-47-282.000. 17-09-28-00-47-283.000, and 17-09-28-00-47-284.000 are to be sold and redeemed together RL2461 Page 1 of 3

8/20/2019

#### NOTICE OF REAL PROPERTY TAX SALE Hamilton County Indiana Beginning 10:00 AM, 09/19/2019 Hamilton County Government & Judicial Building, One Hamilton County Square, Noblesville 46060

Une Hamiton County Square, Noblesville 40000 Local Time 291900198 17-09-28-00-47-253.000 \$228.26 West Clay LLC Acreage .00, Section 28, Township 18, Range 3, WENTWORTH AT WESTCLAY CONDO, Square Feet (condo) 204.00, Building C, % of Common Area, Garage: G67 0 Grenville St 17-09-28-00-47-247.000, 17-09-28-00-47-251.000, 17-09-28-00-47-249.000, 17-09-28-00-47-250.000, 17-09-28-00-47-251.000, 17-09-28-00-47-252.000, 17-09-28-00-47-250.000, 17-09-28-00-47-251.000, 17-09-28-00-47-258.000, 17-09-28-00-47-256.000, 17-09-28-00-47-250.000, 17-09-28-00-47-258.000, 17-09-28-00-47-262.000, 17-09-28-00-47-263.000, 17-09-28-00-47-261.000, 17-09-28-00-47-265.000, 17-09-28-00-47-263.000, 17-09-28-00-47-267.000, 17-09-28-00-47-265.000, 17-09-28-00-47-260.000, 17-09-28-00-47-267.000, 17-09-28-00-47-268.000, 17-09-28-00-47-260.000, 17-09-28-00-47-270.000, 17-09-28-00-47-268.000, 17-09-28-00-47-275.000, 17-09-28-00-47-270.000, 17-09-28-00-47-271.000, 17-09-28-00-47-275.000, 17-09-28-00-47-276.000, 17-09-28-00-47-277.000, 17-09-28-00-47-275.000, 17-09-28-00-47-276.000, 17-09-28-00-47-277.000, 17-09-28-00-47-275.000, 17-09-28-00-47-276.000, 17-09-28-00-47-278.000, 17-09-28-00-47-278.000, 17-09-28-00-47-276.000, 17-09-28-00-47-278.000, 17-09-28-00-47-278.000, 17-09-28-00-47-276.000, 17-09-28-00-47-278.000, 17-09-28-00-47-278.000, 17-09-28-00-47-276.000, 17-09-28-00-47-278.000, 17-09-28-00-47-278.000, 17-09-28-00-47-278.000, 17-09-28-00-47-278.000, 17-09-28-00-47-278.000, 17-09-28-00-47-28.000,

291900199 17-09-28-00-47-254.000 \$228.26 West Clay LLC Acreage .00, Section 28, Township 18, Range 3, WENTWORTH AT WESTCLAY CONDO, Square Feet (condo) 205.00, Building C, % of Common Area, Garage: G68 0 Grenville St 17-09-28-00-47-247.000, 17-09-28-00-47-248.000, 17-09-28-00-47-252.000, 17-09-28-00-47-250.000, 17-09-28-00-47-251.000, 17-09-28-00-47-255.000, 17-09-28-00-47-250.000, 17-09-28-00-47-251.000, 17-09-28-00-47-255.000, 17-09-28-00-47-250.000, 17-09-28-00-47-257.000, 17-09-28-00-47-255.000, 17-09-28-00-47-250.000, 17-09-28-00-47-260.000, 17-09-28-00-47-261.000, 17-09-28-00-47-265.000, 17-09-28-00-47-260.000, 17-09-28-00-47-261.000, 17-09-28-00-47-268.000, 17-09-28-00-47-260.000, 17-09-28-00-47-270.000, 17-09-28-00-47-268.000, 17-09-28-00-47-260.000, 17-09-28-00-47-270.000, 17-09-28-00-47-271.000, 17-09-28-00-47-272.000, 17-09-28-00-47-273.000, 17-09-28-00-47-271.000, 17-09-28-00-47-278.000, 17-09-28-00-47-279.000, 17-09-28-00-47-271.000, 17-09-28-00-47-278.000, 17-09-28-00-47-278.000, 17-09-28-00-47-280.000, 17-09-28-00-47-278.000, 17-09-28-00-47-278.000, 17-09-28-00-47-280.000, 17-09-28-00-47-278.000, 17-09-28-00-47-278.000, 17-09-28-00-47-278.000, 17-09-28-00-47-278.000, 17-09-28-00-47-283.000, and 17-09-28-00-47-284.000 are to be sold and redeemed together 291900200 17-09-28-00-47-255.000 \$228.26 West Clay LLC Acreage

291900200 17-09-28-00-47-255.000 \$228.26 West Clay LLC Acreage .00, Section 28, Township 18, Range 3, WENTWORTH AT WESTCLAY CONDO, Square Feet (condo) 205.00, Building C, % of Common Area, Garage: G69 0 Grenville St 17-09-28-00-47-247.000, 17-09-28-00-47-248.000, 17-09-28-00-47-252.000, 17-09-28-00-47-250.000, 17-09-28-00-47-251.000, 17-09-28-00-47-255.000, 17-09-28-00-47-255.000, 17-09-28-00-47-257.000, 17-09-28-00-47-255.000, 17-09-28-00-47-250.000, 17-09-28-00-47-257.000, 17-09-28-00-47-255.000, 17-09-28-00-47-250.000, 17-09-28-00-47-260.000, 17-09-28-00-47-261.000, 17-09-28-00-47-265.000, 17-09-28-00-47-260.000, 17-09-28-00-47-267.000, 17-09-28-00-47-265.000, 17-09-28-00-47-260.000, 17-09-28-00-47-270.000, 17-09-28-00-47-271.000, 17-09-28-00-47-275.000, 17-09-28-00-47-273.000, 17-09-28-00-47-271.000, 17-09-28-00-47-275.000, 17-09-28-00-47-270.000, 17-09-28-00-47-271.000, 17-09-28-00-47-278.000, 17-09-28-00-47-279.000, 17-09-28-00-47-283.000, and 17-09-28-00-47-28.000, 17-09-28-00-47-28-00-47-28-00-47-283.000, and 17-09-28-00-47-28.000, 17-09-28-00-47-28-00-47-28-00-47-283.000, and 17-09-28-00-47-28.000, 17-09-28-00-47-28-00-47-28-000, and 17-09-28-00-47-28.000, 17-09-28-00-47-28-00-47-28-000, and 17-09-28-00-47-28.000, 17-09-28-00-47-28-00-47-28-000, and 17-09-28-00-47-28.000, 17-09-28-00-47-28-00-47-28-000, and 17-09-28-00-47-28.000, 17-09-28-00-47-28-000, 17-09-28-00-47-28-000, and 17-09-28-00-47-28.000, 17-09-28-00-47-28-000, 17-09-28-00-47-28-000, and 17-09-28-00-47-28.000, 17-09-28-00-47-28-000, 17-09-28-00-47-28-000, and 17-09-28-00-47-28.000, 17-09-28-00-47-28-000, 17-09-28-00-47-28-000, and 17-09-28-00-47-28.000, 17-09-28-00-47-28-00-47-28-000, and 17-09-28-00-47-28.000, 17-09-28-00-47-28-00-47-28-000, and 17-09-28-00-47-28-000, 17-09-28-00-47-28-00-47-28-000, and 17-09-28-00-47-28-00-47-28-000, 17-09-28-00-47-28-00-47-28-000, and 17-09-28-00-47-28-000, 17-09-28-00-47-28-00-47-28-000, and 17-09-28-00-47-28-000, 17-09-28-00-47-28-00-47-28-000, and 17-09-28-00-47-28-000, 17-09-28-00-47-28-00-47-28-000

291900201 17-09-28-00-47-256.000 \$228.26 West Clay LLC Acreage .00, Section 28, Township 18, Range 3, WENTWORTH AT WESTCLAY CONDO, Square Feet (condo) 204.00, Building C, % of Common Area, Garage: G70 0 Grenville St 17-09-28-00-47-250.000, 17-09-28-00-47-248.000, 17-09-28-00-47-252.000, 17-09-28-00-47-250.000, 17-09-28-00-47-251.000, 17-09-28-00-47-255.000, 17-09-28-00-47-250.000, 17-09-28-00-47-257.000, 17-09-28-00-47-255.000, 17-09-28-00-47-250.000, 17-09-28-00-47-257.000, 17-09-28-00-47-258.000, 17-09-28-00-47-250.000, 17-09-28-00-47-260.000, 17-09-28-00-47-261.000, 17-09-28-00-47-265.000, 17-09-28-00-47-260.000, 17-09-28-00-47-267.000, 17-09-28-00-47-265.000, 17-09-28-00-47-260.000, 17-09-28-00-47-270.000, 17-09-28-00-47-268.000, 17-09-28-00-47-270.000, 17-09-28-00-47-270.000, 17-09-28-00-47-271.000, 17-09-28-00-47-272.000, 17-09-28-00-47-273.000, 17-09-28-00-47-271.000, 17-09-28-00-47-278.000, 17-09-28-00-47-279.000, 17-09-28-00-47-271.000, 17-09-28-00-47-278.000, 17-09-28-00-47-279.000, 17-09-28-00-47-278.000, 17-09-28-00-47-278.000, 17-09-28-00-47-279.000, 17-09-28-00-47-28.000, 17-09-28-00-47-278.000, 17-09-28-00-47-279.000, 17-09-28-00-47-278.000, 17-09-28-00-47-278.000, 17-09-28-00-47-279.000, 17-09-28-00-47-278.000, 17-09-28-00-47-278.000, 17-09-28-00-47-279.000, 17-09-28-00-47-278.000, 17-09-28-00-47-278.000, 17-09-28-00-47-279.000, 17-09-28-00-47-278.000, 17-09-28-00-47-278.000, 17-09-28-00-47-278.000, 17-09-28-00-47-278.000, 17-09-28-00-47-278.000, 17-09-28-00-47-278.000, 17-09-28-00-47-278.000, 17-09-28-00-47-278.000, 17-09-28-00-47-28-00-47-28-00-47-278.000, 17-09-28-00-47-278.000, 17-09-28-00-47-28-00-47-28-00-47-28.000, 17-09-28-00-47-28-0000, 17-09-28-00-47

are to be sold and redeemed together 291900202 17-09-28-00-47-257.000 \$228.26 West Clay LLC Acreage .00, Section 28, Township 18, Range 3, WENTWORTH AT WESTCLAY CONDO, Square Feet (condo) 204.00, Building D, % of Common Area, Garage: G71 0 Grenville St 17-09-28-00-47-247.000, 17-09-28-00-47-248.000, 17-09-28-00-47-249.000, 17-09-28-00-47-250.000, 17-09-28-00-47-251.000, 17-09-28-00-47-255.000, 17-09-28-00-47-250.000, 17-09-28-00-47-251.000, 17-09-28-00-47-255.000, 17-09-28-00-47-250.000, 17-09-28-00-47-257.000, 17-09-28-00-47-258.000, 17-09-28-00-47-250.000, 17-09-28-00-47-260.000, 17-09-28-00-47-261.000, 17-09-28-00-47-265.000, 17-09-28-00-47-260.000, 17-09-28-00-47-267.000, 17-09-28-00-47-265.000, 17-09-28-00-47-260.000, 17-09-28-00-47-267.000, 17-09-28-00-47-272.000, 17-09-28-00-47-272.000, 17-09-28-00-47-270.000, 17-09-28-00-47-271.000, 17-09-28-00-47-278.000, 17-09-28-00-47-273.000, 17-09-28-00-47-271.000, 17-09-28-00-47-278.000, 17-09-28-00-47-279.000, 17-09-28-00-47-278.000, 17-09-28-00-47-278.000, 17-09-28-00-47-279.000, 17-09-28-00-47-28.000, 17-09-28-00-47-278.000, 17-09-28-00-47-279.000, 17-09-28-00-47-28.000, 17-09-28-00-47-278.000, 17-09-28-00-47-278.000, 17-09-28-00-47-28.000, 17-09-28-00-47-278.000, 17-09-28-00-47-278.000, 17-09-28-00-47-28.000, 17-09-28-00-47-278.000, 17-09-28-00-47-278.000, 17-09-28-00-47-28.000, 17-09-28-00-47-278.000, 17-09-28-00-47-278.000, 17-09-28-00-47-28.000, 17-09-28-00-47-278.000, 17-09-28-00-47-28.000, 17-09-28-00-47-28.000, 17-09-28-00-47-278.000, 17-09-28-00-47-28

291900203 17-09-28-00-47-258.000 \$228.26 West Clay LLC Acreage .00, Section 28, Township 18, Range 3, WENTWORTH AT WESTCLAY CONDO, Square Feet (condo) 205.00, Building D, % of Common Area, Garage: G72 0 Tradd St 17-09-28-00-47-247.000, 17-09-28-00-47-248.000, 17-09-28-00-47-249.000, 17-09-28-00-47-250.000, 17-09-28-00-47-251.000, 17-09-28-00-47-252.000, 17-09-28-00-47-250.000, 17-09-28-00-47-257.000, 17-09-28-00-47-255.000, 17-09-28-00-47-250.000, 17-09-28-00-47-257.000, 17-09-28-00-47-258.000, 17-09-28-00-47-250.000, 17-09-28-00-47-260.000, 17-09-28-00-47-261.000, 17-09-28-00-47-262.000, 17-09-28-00-47-260.000, 17-09-28-00-47-261.000, 17-09-28-00-47-265.000, 17-09-28-00-47-260.000, 17-09-28-00-47-261.000, 17-09-28-00-47-263.000, 17-09-28-00-47-260.000, 17-09-28-00-47-270.000, 17-09-28-00-47-271.000, 17-09-28-00-47-275.000, 17-09-28-00-47-273.000, 17-09-28-00-47-274.000, 17-09-28-00-47-275.000, 17-09-28-00-47-270.000, 17-09-28-00-47-274.000, 17-09-28-00-47-275.000, 17-09-28-00-47-270.000, 17-09-28-00-47-274.000, 17-09-28-00-47-275.000, 17-09-28-00-47-276.000, 17-09-28-00-47-274.000, 17-09-28-00-47-275.000, 17-09-28-00-47-276.000, 17-09-28-00-47-278.000, 17-09-28-00-47-275.000, 17-09-28-00-47-276.000, 17-09-28-00-47-28.000, 17-09-28-00-47-275.000, 17-09-28-00-47-276.000, 17-09-28-00-47-28.000, 17-09-28-00-47-275.000, 17-09-28-00-47-276.000, 17-09-28-00-47-28.000, 17-09-28-00-47-275.000, 17-09-28-00-47-276.000, 17-09-28-00-47-28.000, 17-09-28-00-47-28.000, 17-09-28-00-47-28.000, 17-09-28-00-47-28.000, 17-09-28-00-47-28.000, 17-09-28-00-47-28.000, 17-09-28-00-47-28.000, 17-09-28-00-47-28.000, 17-09-28-00-47-28.000, 17-09-28-00-47-28.000, 17-09-28-00-47-28.000, 17-09-28-00-47-28.000, 17-09-28-00-47-28.0000, 17-09-28-00-47-28.0000, 17-09-28-00-47-28.000, 17-09-28-00-47-28.0000, 17-09-28-00-47-28.000, 17-09-28-00-47-28.0000, 17-09-28-00-47-28.000, 17-09-28-00-47-28.0000, 19-09-28-00-47-28.000, 17-09-28-00-47-28.0000, 19-09-28-00-47-28.000, 17-09-28-00-47-28.0000, 19-09-28-00-47-28.000, 1

```
CONDO, Square Feet (condo) 204.00, Building F, % of Common Area, Garage:
G78 0 Academy Ln 17-09-28-00-47-247.000, 17-09-28-00-47-248.000, 17-
09-28-00-47-249.000, 17-09-28-00-47-250.000, 17-09-28-00-47-254.000,
17-09-28-00-47-255.000, 17-09-28-00-47-253.000, 17-09-28-00-47-254.000,
17-09-28-00-47-255.000, 17-09-28-00-47-256.000, 17-09-28-00-47-257.000,
17-09-28-00-47-258.000, 17-09-28-00-47-256.000, 17-09-28-00-47-263.000,
17-09-28-00-47-261.000, 17-09-28-00-47-265.000, 17-09-28-00-47-263.000,
17-09-28-00-47-267.000, 17-09-28-00-47-265.000, 17-09-28-00-47-266.000,
17-09-28-00-47-267.000, 17-09-28-00-47-268.000, 17-09-28-00-47-260.000,
17-09-28-00-47-273.000, 17-09-28-00-47-274.000, 17-09-28-00-47-275.000,
17-09-28-00-47-273.000, 17-09-28-00-47-277.000, 17-09-28-00-47-275.000,
17-09-28-00-47-276.000, 17-09-28-00-47-277.000, 17-09-28-00-47-278.000,
17-09-28-00-47-278.000, 17-09-28-00-47-278.000, 17-09-28-00-47-278.000,
17-09-28-00-47-278.000, 17-09-28-00-47-278.000, 17-09-28-00-47-278.000,
17-09-28-00-47-278.000, 17-09-28-00-47-278.000, 17-09-28-00-47-278.000,
17-09-28-00-47-278.000, 17-09-28-00-47-278.000, 17-09-28-00-47-278.000,
17-09-28-00-47-278.000, 17-09-28-00-47-278.000, 17-09-28-00-47-278.000,
17-09-28-00-47-278.000, 17-09-28-00-47-288.000, 17-09-28-00-47-288.000,
17-09-28-00-47-278.000, 17-09-28-00-47-288.000, 17-09-28-00-47-288.000,
17-09-28-00-47-278.000, 17-09-28-00-47-288.000, 17-09-28-00-47-288.000,
17-09-28-00-47-288.000, 17-09-28-00-47-288.000, 17-09-28-00-47-288.000,
17-09-28-00-47-288.000, 17-09-28-00-47-288.000, 17-09-28-00-47-288.000,
17-09-28-00-47-288.000, 17-09-28-00-47-288.000, 17-09-28-00-47-288.000,
17-09-28-00-47-288.000, 17-09-28-00-47-288.000, 17-09-28-00-47-288.000,
17-09-28-00-47-288.000, 17-09-28-00-47-288.000, and 17-09-28-00-47-284.000
```

17-09-28-00-47-282.000, 17-09-28-00-47-283.000, and 17-09-28-00-47-284.000 are to be sold and redeemed together 291900210 17-09-28-00-47-265.000 \$228.26 West Clay LLC Acreage .00, Section 28, Township 18, Range 3, WENTWORTH AT WESTCLAY CONDO, Square Feet (condo) 204.00, Building G, % of Common Area, Garage: G79 0 Tradd St 17-09-28-00-47-247.000, 17-09-28-00-47-248.000, 17-09-28-00-47-259.000, 17-09-28-00-47-250.000, 17-09-28-00-47-251.000, 17-09-28-00-47-255.000, 17-09-28-00-47-255.000, 17-09-28-00-47-257.000, 17-09-28-00-47-255.000, 17-09-28-00-47-257.000, 17-09-28-00-47-255.000, 17-09-28-00-47-250.000, 17-09-28-00-47-260.000, 17-09-28-00-47-261.000, 17-09-28-00-47-260.000, 17-09-28-00-47-260.000, 17-09-28-00-47-260.000, 17-09-28-00-47-260.000, 17-09-28-00-47-260.000, 17-09-28-00-47-260.000, 17-09-28-00-47-260.000, 17-09-28-00-47-260.000, 17-09-28-00-47-260.000, 17-09-28-00-47-270.000, 17-09-28-00-47-260.000, 17-09-28-00-47-270.000, 17-09-28-00-47-270.000, 17-09-28-00-47-270.000, 17-09-28-00-47-270.000, 17-09-28-00-47-270.000, 17-09-28-00-47-270.000, 17-09-28-00-47-270.000, 17-09-28-00-47-270.000, 17-09-28-00-47-270.000, 17-09-28-00-47-270.000, 17-09-28-00-47-270.000, 17-09-28-00-47-270.000, 17-09-28-00-47-270.000, 17-09-28-00-47-270.000, 17-09-28-00-47-270.000, 17-09-28-00-47-278.000, 17-09-28-00-47-278.000, 17-09-28-00-47-278.000, 17-09-28-00-47-278.000, 17-09-28-00-47-278.000, 17-09-28-00-47-278.000, 17-09-28-00-47-278.000, 17-09-28-00-47-278.000, 17-09-28-00-47-28.0000, 17-09-28-00-47-28

29190021117-09-28-00-47-266.000 \$228.26 West Clay LLC Acreage .00, Section 28, Township 18, Range 3, WENTWORTH AT WESTCLAY CONDO, Square Feet (condo) 205.00, Building G, % of Common Area, Garage: G80 0 Tradd St 17-09-28-00-47-247.000, 17-09-28-00-47-251.000, 17-09-28-00-47-252.000, 17-09-28-00-47-253.000, 17-09-28-00-47-251.000, 17-09-28-00-47-255.000, 17-09-28-00-47-253.000, 17-09-28-00-47-257.000, 17-09-28-00-47-255.000, 17-09-28-00-47-250.000, 17-09-28-00-47-257.000, 17-09-28-00-47-258.000, 17-09-28-00-47-250.000, 17-09-28-00-47-263.000, 17-09-28-00-47-261.000, 17-09-28-00-47-262.000, 17-09-28-00-47-266.000, 17-09-28-00-47-264.000, 17-09-28-00-47-265.000, 17-09-28-00-47-266.000, 17-09-28-00-47-261.000, 17-09-28-00-47-265.000, 17-09-28-00-47-260.000, 17-09-28-00-47-270.000, 17-09-28-00-47-271.000, 17-09-28-00-47-275.000, 17-09-28-00-47-273.000, 17-09-28-00-47-274.000, 17-09-28-00-47-275.000, 17-09-28-00-47-279.000, 17-09-28-00-47-274.000, 17-09-28-00-47-275.000, 17-09-28-00-47-279.000, 17-09-28-00-47-274.000, 17-09-28-00-47-275.000, 17-09-28-00-47-279.000, 17-09-28-00-47-274.000, 17-09-28-00-47-275.000, 17-09-28-00-47-279.000, 17-09-28-00-47-274.000, 17-09-28-00-47-275.000, 17-09-28-00-47-279.000, 17-09-28-00-47-274.000, 17-09-28-00-47-275.000, 17-09-28-00-47-279.000, 17-09-28-00-47-274.000, 17-09-28-00-47-275.000, 17-09-28-00-47-279.000, 17-09-28-00-47-274.000, 17-09-28-00-47-278.000, 17-09-28-00-47-279.000, 17-09-28-00-47-278.000, 17-09-28-00-47-278.000, 17-09-28-00-47-282.000, 17-09-28-00-47-280.000, 17-09-28-00-47-281.000, 17-09-28-00-47-282.000, 17-09-28-00-47-283.000, and 17-09-28-00-47-284.000

and to be soft and redecting loganization of the second second reduction of the second reduction reduction of the second reduction reduc

are to be sold and redeemed together 291900213 17-09-28-00-47-268.000 \$228.26 West Clay LLC Acreage .00, Section 28, Township 18, Range 3, WENTWORTH AT WESTCLAY CONDO, Square Feet (condo) 205.00, Building G, % of Common Area, Garage: G82 0 University Cres 17-09-28-00-47-247.000, 17-09-28-00-47-248.000, 17-09-28-00-47-252.000, 17-09-28-00-47-253.000, 17-09-28-00-47-251.000, 17-09-28-00-47-252.000, 17-09-28-00-47-253.000, 17-09-28-00-47-254.000, 17-09-28-00-47-255.000, 17-09-28-00-47-259.000, 17-09-28-00-47-254.000, 17-09-28-00-47-258.000, 17-09-28-00-47-259.000, 17-09-28-00-47-263.000, 17-09-28-00-47-261.000, 17-09-28-00-47-265.000, 17-09-28-00-47-263.000, 17-09-28-00-47-261.000, 17-09-28-00-47-265.000, 17-09-28-00-47-266.000, 17-09-28-00-47-267.000, 17-09-28-00-47-268.000, 17-09-28-00-47-269.000, 17-09-28-00-47-273.000, 17-09-28-00-47-271.000, 17-09-28-00-47-267.000, 17-09-28-00-47-273.000, 17-09-28-00-47-271.000, 17-09-28-00-47-275.000, 17-09-28-00-47-273.000, 17-09-28-00-47-277.000, 17-09-28-00-47-275.000, 17-09-28-00-47-273.000, 17-09-28-00-47-270.000, 17-09-28-00-47-275.000, 17-09-28-00-47-273.000, 17-09-28-00-47-270.000, 17-09-28-00-47-275.000, 17-09-28-00-47-273.000, 17-09-28-00-47-28.000, 17-09-28-00-47-275.000, 17-09-28-00-47-273.000, 17-09-28-00-47-28.000, 17-09-28-00-47-275.000, 17-09-28-00-47-273.000, 17-09-28-00-47-28.000, 17-09-28-00-47-275.000, 17-09-28-00-47-273.000, 17-09-28-00-47-28.000, 17-09-28-00-47-275.000, 17-09-28-00-47-270.000, 17-09-28-00-47-28.000, 17-09-28-00-47-278.000, 17-09-28-00-47-272.000, 17-09-28-00-47-28.000, 17-09-28-00-47-278.000, 17-09-28-00-47-28.000, 17-09-28-00-47-28.0000, 17-09-28-00-47-28.0000, 17-09-28-00-47-28.000, 17-09-28-00-47-28.0000, 17-09-28-00-47-28.0000, 17-09-28-00-47-28.000, 17-09-28-00-47-28.0000, and 17-09-28-00-47-28.0000, 17-09-28-00-47-28.000, 17-09-28-00-47-28.0000, and 17-09-28-00-47-28.0000

201900214 17-09-28-00-47-269.000 \$228.26 West Clay LLC Acreage .00, Section 28, Township 18, Range 3, WENTWORTH AT WESTCLAY CONDO, Square Feet (condo) 205.00, Building G, % of Common Area, Garage: G83 University Cres 17-09-28-00-47-247.000, 17-09-28-00-47-248.000, 17-09-28-00-47-249.000, 17-09-28-00-47-253.000, 17-09-28-00-47-251.000, 17-09-28-00-47-252.000, 17-09-28-00-47-253.000, 17-09-28-00-47-257.000, 17-09-28-00-47-255.000, 17-09-28-00-47-250.000, 17-09-28-00-47-257.000, 17-09-28-00-47-258.000, 17-09-28-00-47-250.000, 17-09-28-00-47-260.000, 17-09-28-00-47-261.000, 17-09-28-00-47-262.000, 17-09-28-00-47-260.000, 17-09-28-00-47-261.000, 17-09-28-00-47-262.000, 17-09-28-00-47-260.000, 17-09-28-00-47-261.000, 17-09-28-00-47-268.000, 17-09-28-00-47-260.000, 17-09-28-00-47-270.000, 17-09-28-00-47-271.000, 17-09-28-00-47-269.000, 17-09-28-00-47-277.000, 17-09-28-00-47-274.000, 17-09-28-00-47-278.000, 17-09-28-00-47-276.000, 17-09-28-00-47-274.000, 17-09-28-00-47-278.000, 17-09-28-00-47-276.000, 17-09-28-00-47-28.000, 17-09-28-00-47-278.000, 17-09-28-00-47-276.000, 17-09-28-00-47-28.000, 17-09-28-00-47-278.000, 17-09-28-00-47-276.000, 17-09-28-00-47-28.000, 17-09-28-00-47-278.000, 17-09-28-00-47-276.000, 17-09-28-00-47-28.000, 17-09-28-00-47-278.000, 17-09-28-00-47-276.000, 17-09-28-00-47-28.000, 17-09-28-00-47-278.000, 17-09-28-00-47-278.000, 17-09-28-00-47-28.000, 17-09-28-00-47-278.000, 17-09-28-00-47-278.000, 17-09-28-00-47-28.000, 17-09-28-00-47-278.000, 17-09-28-00-47-278.000, 17-09-28-00-47-28.000, 17-09-28-00-47-28.0000, 17-09-28-00-47-278.000, 17-09-28-00-47-28.0000, 17-09-28-00-47-28.0000, 17-09-28-00-47-28.0000, 17-09-28-00-47-28.0000, 17-09-28-00-47-28.0000, 17-09-28-00-47-28.0000, 17-09-28-00-47-28.0000, 17-09-28-00-47-28.0000, 17-09-28-00-47-28.0000, 17-09-28-00-47-28.0000, 17-09-28-00-47-28.0000, 17-09-28-00-47-28.0000, 17-09-28-00-47-28.0000, 17-09-28-00-47-28.0000, 17-09-28-00-47-28.0000, 17-09-28-00-47-28.0000, 17-09-28-00-47-28.0000, 17-09-28-00-47-28.00000, 17-09-28-00-47-28.0000, 17-09-28-00

are to be sold and redeemed together 291900215 17-09-28-00-47-270.000 \$228.26 West Clay LLC Acreage .00, Section 28, Township 18, Range 3, WENTWORTH AT WESTCLAY CONDO, Square Feet (condo) 204.00, Building G, % of Common Area, Garage: G84 0 University Cres 17-09-28-00-47-247.000, 17-09-28-00-47-248.000, 17-09-28-00-47-249.000, 17-09-28-00-47-250.000, 17-09-28-00-47-251.000, 7-09-28-00-47-252.000, 17-09-28-00-47-253.000, 17-09-28-00-47-254.000, 17-09-28-00-47-255.000, 17-09-28-00-47-255.000, 17-09-28-00-47-256.000, 17-09-28-00-47-257.000, 17-09-28-00-47-251:000, 17-09-28-00-47-259:000, 17-09-28-00-47-261:000, 17-09-28-00-47-260:000, 17-09-28-00-47-200, 17-000, 17-09-28-00-47-200, 17-00-28-00-200, 17-00-28-00-28-000, 17-00-28-000, 17-00-28-00-28-00-28-000, 17-00-28-00-28-000, 17-00-28-000, 17-00-28-00-28-00-28-000, 17-00-28-00-28-000, 17-00-28-00 17-09-28-00-47-264.000, 17-09-28-00-47-265.000, 17-09-28-00-47-267.000, 17-09-28-00-47-267.000, 17-09-28-00-47-267.000, 17-09-28-00-47-269.000, 17-09-28-00-47-270.000, 17-09-28-00-47-271.000, 17-09-28-00-47-272.000, 17-09-28-00-47-273.000, 17-09-28-00-47-275.000, 17-09-28-00-47-276,000, 17-09-28-00-47-277,000, 17-09-28-00-47-278,000, 17-09-28-00-47-278,000, 17-09-28-00-47-278,000, 17-09-28-00-47-278,000, 17-09-28-00-47-278,000, 17-09-28-00-47-28,000, 17-09-28-00-47,000, 17-09-28-00, 17-09-2 17-09-28-00-47-282.000, 17-09-28-00-47-283.000, and 17-09-28-00-47-284.000 are to be sold and redeemed together 291900216 17-09-28-00-47-271.000 \$228.26 West Clay LLC Acreage .00 Section 28, Township 18, Range 3, WENTWORTH AT WESTCLAY CONDO. Square Feet (condo) 204.00, Building H, % of Common Area, Garage: G85 0 University Cres 17-09-28-00-47-247.000, 17-09-28-00-47-248.000, 17-17-09-28-00-47-255.000, 17-09-28-00-47-255.000, 17-09-28-00-47-257.000 17-09-28-00-47-258.000, 17-09-28-00-47-259.000, 17-09-28-00-47-257.000 17-09-28-00-47-261.000, 17-09-28-00-47-262.000, 17-09-28-00-47-263.000, 17-09-28-00-28-00-47-263.000, 17-09-28-00-28-000, 17-09-28-000, 17 17-09-28-00-47-267.000, 17-09-28-00-47-268.000, 17-09-28-00-47-269.000 17-09-28-00-47-270.000, 17-09-28-00-47-271.000, 17-09-28-00-47-272.000  $\begin{array}{c} 17 - 09 - 28 - 00 - 47 - 273 \,, 000, \, 17 - 09 - 28 - 00 - 47 - 274 \,, 000, \, 17 - 09 - 28 - 00 - 47 - 275 \,, 000, \\ 17 - 09 - 28 - 00 - 47 - 276 \,, 000, \, 17 - 09 - 28 - 00 - 47 - 277 \,, 000, \, 17 - 09 - 28 - 00 - 47 - 278 \,, 000, \\ \end{array}$ 17-09-28-00-47-279.000, 17-09-28-00-47-280.000, 17-09-28-00-47-281.000 17-09-28-00-47-282.000, 17-09-28-00-47-283.000, and 17-09-28-00-47-284.000 are to be sold and redeemed together 291900217 17-09-28-00-47-272.000 \$228.26 West Clay LLC Acreage .00, Section 28, Township 18, Range 3, WENTWORTH AT WESTCLAY CONDO Square Feet (condo) 205.00, Building H, % of Common Area, Garage: G86 0 University Cres 17-09-28-00-47-247.000, 17-09-28-00-47-248.000, 17-09-28-00-47-249.000, 17-09-28-00-47-251.000, 7-09-28-00-47-252.000, 17-09-28-00-47-253.000, 17-09-28-00-47-254.000, 17-09-28-00-47-255.000, 17-09-28-00-47-255.000, 17-09-28-00-47-256.000, 17-09-28-00-47-257.000, 17-09-28-00-47-258.000, 17-09-28-00-47-259.000, 17-09-28-00-47-261.000, 17-09-28-00-47-261.000, 17-09-28-00-47-261.000, 17-09-28-00-47-262.000, 17-09-28-00-47-263.000, 17-09-28-00-47-264.000, 17-09-28-00-47-265.000, 17-09-28-00-47-267.000, 17-09-28-00-47-267.000, 17-09-28-00-47-269.000 17-09-28-00-47-270.000, 17-09-28-00-47-271.000, 17-09-28-00-47-272.000, 17-09-28-00-47-273.000, 17-09-28-00-47-275.000, 17-09-28-00-47-276.000, 17-09-28-00-47-277.000, 17-09-28-00-47-278.000, 17-09-28-00-47-279.000, 17-09-28-00-47-281.000, 17-09-28-00-47-280.000, 17-09-28-00-47-280.000, 17-09-28-00-47-280.000, 17-09-28-00-47-280.000, 17-09-28-00-47-282.000, 17-09-28-00-47-283.000, and 17-09-28-00-47-284.000 are to be sold and redeemed together 291900218 17-09-28-00-47-273.000 \$228.26 West Clay LLC Acreage .00, Section 28, Township 18, Range 3, WENTWORTH AT WESTCLAY CONDO. Square Feet (condo) 205.00, Building H, % of Common Area, Garage: G87 0 University Cres 17-09-28-00-47-247.000, 17-09-28-00-47-248.000, 17-09-28-00-47-249.000, 17-09-28-00-47-250.000, 17-09-28-00-47-251.000, 17-09-28-00-47-252.000, 17-09-28-00-47-251.000, 17-09-28-00-47-254.000 17-09-28-00-47-255.000, 17-09-28-00-47-256.000, 17-09-28-00-47-257.000, 17-09-28-00-47-258.000, 17-09-28-00-47-259.000, 17-09-28-00-47-250.000, 17-09-28-00-47-250.000, 17-09-28-00-47-250.000, 17-09-28-00-47-259.000, 17-09-28-00-47-250.000, 17-09-28-00-47-259.000, 17-09-28-00-47-250.000, 17-09-28-200-47-250.000, 17-09-28-200-47-250.000, 17-09-28-200-47-250.000, 17-17-09-28-00-47-261.000, 17-09-28-00-47-262.000, 17-09-28-00-47-263.000 17-09-28-00-47-264.000, 17-09-28-00-47-265.000, 17-09-28-00-47-266.000 17-09-28-00-47-267.000, 17-09-28-00-47-268.000, 17-09-28-00-47-269.000, 17-09-28-00-47-270.000, 17-09-28-00-47-200-200, 17-09-28-00-47-200-200, 17-09-28-00-47-200-200, 17-09-28-00-47-200-200, 17-09-28-00-47-200, 17-09-28-00-47-200, 17-09-28-00-47-200-200, 17-09-28-00-47-200, 17-09-28-00-47-200, 17-09-28-00-47-200, 17-09-28-00-47-200, 17-09-28-00-47-200, 17-09-28-00-47-200, 17-09-28-00-47-200, 17-09-28-00-47-200, 17-09-28-00-47-200, 17-09-28-00-47-200, 17-09-28-00-47-200, 17-09-28-00-47-200, 17-09-200, 17-09-200, 17-09-200, 17-09-200, 17-09-200, 17-09-200, 17-09-200, 17-09-200, 17-09-200, 17-09-200, 17-09-28-00-47-273.000, 17-09-28-00-47-274.000, 17-09-28-00-47-275.000, 17-09-28-00-47-276.000, 17-09-28-00-47-276.000, 17-09-28-00-47-277.000, 17-09-28-00-47-278.000, 17-09-28-28.000, 17-09-28-28.000, 17-09-28-28.000, 17-09-28-28.000, 17-09-28-2 17-09-28-00-47-279.000, 17-09-28-00-47-280.000, 17-09-28-00-47-281.000, 17-09-28-00-47-281.000, 17-09-28-00-47-281.000, 17-09-28-00-47-281.000, and 17-09-28-00-47-284.000 are to be sold and redeemed together 291900219 17-09-28-00-47-274.000 \$228.26 West Clay LLC Acreage .00, Section 28, Township 18, Range 3, WENTWORTH AT WESTCLAY CONDO, Square Feet (condo) 204.00, Building H, % of Common Area, Garage: G88 0 University Cres 17-09-28-00-47-247.000, 17-09-28-00-47-248.000, 17-09-28-00-47-249.000, 17-09-28-00-47-251.000, 7-09-28-00-47-252.000, 17-09-28-00-47-253.000, 17-09-28-00-47-254.000, 17-09-28-00-47-255.000, 17-09-28-00-47-255.000, 17-09-28-00-47-256.000, 17-09-28-00-47-257.000, 17-09-28-00-47-258.000, 17-09-28-00-47-259.000, 17-09-28-00-47-260.000 17-09-28-00-47-261.000, 17-09-28-00-47-262.000, 17-09-28-00-47-263.000 17-09-28-00-47-264.000, 17-09-28-00-47-265.000, 17-09-28-00-47-266.000 17-09-28-00-47-267.000, 17-09-28-00-47-268.000, 17-09-28-00-47-269.000, 17-09-28-00-47-270.000, 17-09-28-00-47-271.000, 17-09-28-00-47-272.000 17-09-28-00-47-273.000, 17-09-28-00-47-274.000, 17-09-28-00-47-275.000 17-09-28-00-47-276.000, 17-09-28-00-47-277.000, 17-09-28-00-47-278.000 17-09-28-00-47-279.000, 17-09-28-00-47-280.000, 17-09-28-00-47-281.000 17-09-28-00-47-282.000, 17-09-28-00-47-283.000, and 17-09-28-00-47-284.000 are to be sold and redeemed together 291900220 17-09-28-00-47-275.000 \$228.26 West Clay LLC Acrea .00, Section 28, Township 18, Range 3, WENTWORTH AT WESTCLAY CONDO, Square Feet (condo) 204.00, Building I, % of Common Area, Garage G89 0 University Cres 17-09-28-00-47-247.000, 17-09-28-00-47-248.000, 17-09-28-00-47-249.000, 17-09-28-00-47-250.000, 17-09-28-00-47-251.000, 17-09-28-00-47-252.000, 17-09-28-00-47-253.000, 17-09-28-00-47-254.000, 17-09-28-00-47-255.000, 17-09-28-00-47-256.000, 17-09-28-00-47-257.000 17-09-28-00-47-258.000, 17-09-28-00-47-259.000, 17-09-28-00-47-260.000 17-09-28-00-47-261.000, 17-09-28-00-47-262.000, 17-09-28-00-47-263.000 17-09-28-00-47-264.000, 17-09-28-00-47-265.000, 17-09-28-00-47-266.000, 17-09-28-00-47-267.000, 17-09-28-00-47-268.000, 17-09-28-00-47-269.000

17-09-28-00-47-270.000, 17-09-28-00-47-271.000, 17-09-28-00-47-272.000, 17-09-28-00-47-272.000, 17-09-28-00-47-275.000, 17-09-28-00-47-275.000, 17-09-28-00-47-275.000, 17-09-28-00-47-278.000, 17-09-28-00-47-278.000, 17-09-28-00-47-280.000, 17-09-28-00-40, 12000, 17-09-28-00-40, 12000, 12000, 12000, 12000, 12000, 12000, 12000, 12000, 12000, 12000, 12000, 12000, 120

291900221117-09-28-00-47-276.000 \$228.26 West Clay LLC Acreage 0.0, Section 28, Township 18, Range 3, WENTWORTH AT WESTCLAY CONDO, Square Feet (condo) 205.00, Building 1, % of Common Area, Garage: G90 0 University Cres 17-09-28-00-47-247.000, 17-09-28-00-47-248.000, 17-09-28-00-47-249.000, 17-09-28-00-47-250.000, 17-09-28-00-47-251.000, 17-09-28-00-47-255.000, 17-09-28-00-47-250.000, 17-09-28-00-47-254.000, 17-09-28-00-47-255.000, 17-09-28-00-47-250.000, 17-09-28-00-47-257.000, 17-09-28-00-47-258.000, 17-09-28-00-47-250.000, 17-09-28-00-47-260.000, 17-09-28-00-47-261.000, 17-09-28-00-47-265.000, 17-09-28-00-47-260.000, 17-09-28-00-47-261.000, 17-09-28-00-47-265.000, 17-09-28-00-47-260.000, 17-09-28-00-47-270.000, 17-09-28-00-47-265.000, 17-09-28-00-47-260.000, 17-09-28-00-47-270.000, 17-09-28-00-47-271.000, 17-09-28-00-47-272.000, 17-09-28-00-47-270.000, 17-09-28-00-47-271.000, 17-09-28-00-47-272.000, 17-09-28-00-47-270.000, 17-09-28-00-47-271.000, 17-09-28-00-47-278.000, 17-09-28-00-47-270.000, 17-09-28-00-47-277.000, 17-09-28-00-47-278.000, 17-09-28-00-47-279.000, 17-09-28-00-47-278.000, 17-09-28-00-47-278.000, 17-09-28-00-47-278.000, 17-09-28-00-47-278.000, 17-09-28-00-47-278.000, 17-09-28-00-47-278.000, 17-09-28-00-47-278.000, 17-09-28-00-47-278.000, 17-09-28-00-47-278.000, 17-09-28-00-47-278.000, 17-09-28-00-47-278.000, 17-09-28-00-47-278.000, 17-09-28-00-47-278.000, 17-09-28-00-47-278.000, 17-09-28-00-47-280.000, 17-09-28-00-47-278.000, 17-09-28-00-47-278.000, 17-09-28-00-47-278.000, 17-09-28-00-47-280.000, 17-09-28-00-47-278.000, 17-09-28-00-47-280.000, 17-09-28-00-47-278.000, 17-09-28-00-47-280.000, 17-09-28-00-47-278.000, 17-09-28-00-47-280.000, 17-09-28-00-47-280.000, 17-09-28-00-47-278.000, 17-09-28-00-47-280.000, 17-09-28-00-47-280.000, 100-928-00-47-280.000, 17-09-28-00-47-280.000, 17-09-28-00-47-280.000, 100-09-28-00-47-280.000, 17-09-28-00-47-280.000, 17-09-28-00-47-280.000, 100-09-28-00-47-280.000, 17-09-28-00-47-280.000, 17-09-28-00-47-280.000, 10-09-28-00-47-280.000, 17-09-28-00-47-280.000, 10

are to be sold and redeemed together 291900222 17-09-28-00-47-277.000 \$228.26 West Clay LLC Acreage .00, Section 28, Township 18, Range 3, WENTWORTH AT WESTCLAY CONDO, Square Feet (condo) 205.00, Building 1, % of Common Area, Garage: G91 0 University Cres 17-09-28-00-47-247.000, 17-09-28-00-47-248.000, 17-09-28-00-47-249.000, 17-09-28-00-47-250.000, 17-09-28-00-47-251.000, 17-09-28-00-47-255.000, 17-09-28-00-47-250.000, 17-09-28-00-47-251.000, 17-09-28-00-47-255.000, 17-09-28-00-47-250.000, 17-09-28-00-47-257.000, 17-09-28-00-47-258.000, 17-09-28-00-47-250.000, 17-09-28-00-47-260.000, 17-09-28-00-47-261.000, 17-09-28-00-47-265.000, 17-09-28-00-47-260.000, 17-09-28-00-47-267.000, 17-09-28-00-47-266.000, 17-09-28-00-47-260.000, 17-09-28-00-47-270.000, 17-09-28-00-47-271.000, 17-09-28-00-47-272.000, 17-09-28-00-47-270.000, 17-09-28-00-47-271.000, 17-09-28-00-47-278.000, 17-09-28-00-47-270.000, 17-09-28-00-47-271.000, 17-09-28-00-47-278.000, 17-09-28-00-47-279.000, 17-09-28-00-47-271.000, 17-09-28-00-47-278.000, 17-09-28-00-47-279.000, 17-09-28-00-47-271.000, 17-09-28-00-47-278.000, 17-09-28-00-47-279.000, 17-09-28-00-47-278.000, 17-09-28-00-47-278.000, 17-09-28-00-47-279.000, 17-09-28-00-47-278.000, 17-09-28-00-47-278.000, 17-09-28-00-47-279.000, 17-09-28-00-47-278.000, 17-09-28-00-47-278.000, 17-09-28-00-47-279.000, 17-09-28-00-47-278.000, 17-09-28-00-47-278.000, 17-09-28-00-47-278.000, 17-09-28-00-47-278.000, 17-09-28-00-47-278.000, 17-09-28-00-47-278.000, 17-09-28-00-47-278.000, 17-09-28-00-47-278.000, 17-09-28-00-47-28-00-47-278.000, 17-09-28-00-47-278.000, 17-09-28-00-47-28-00-47-28-00-47-278.000, 17-09-28-00-47-278.000, 17-09-28-00-47-28-00-47-28-00-47-28.000, 17-09-28-00-47-278.000, 17-09-28-00-47-28-00-47-28-00-47-28.000, 17-09-28-00-47-28-00-

17-09-28-00-47-282.000, 17-09-28-00-47-283.000, and 17-09-28-00-47-284.000
 are to be sold and redeemed together
 291900223 17-09-28-00-47-278.000 \$228.26 West Clay LLC Acreage
 00, Section 28, Township 18, Range 3, WENTWORTH AT WESTCLAY
 CONDO, Square Feet (condo) 204.00, Building I, % of Common Area, Garage:
 692 0 University Cres 17-09-28-00-47-250.000, 17-09-28-00-47-248.000,
 17-09-28-00-47-252.000, 17-09-28-00-47-250.000, 17-09-28-00-47-254.000,
 17-09-28-00-47-255.000, 17-09-28-00-47-250.000, 17-09-28-00-47-254.000,
 17-09-28-00-47-255.000, 17-09-28-00-47-250.000, 17-09-28-00-47-257.000,
 17-09-28-00-47-261.000, 17-09-28-00-47-262.000, 17-09-28-00-47-266.000,
 17-09-28-00-47-264.000, 17-09-28-00-47-266.000, 17-09-28-00-47-260.000,
 17-09-28-00-47-270.000, 17-09-28-00-47-271.000, 17-09-28-00-47-272.000,
 17-09-28-00-47-270.000, 17-09-28-00-47-271.000, 17-09-28-00-47-278.000,
 17-09-28-00-47-270.000, 17-09-28-00-47-271.000, 17-09-28-00-47-278.000,
 17-09-28-00-47-270.000, 17-09-28-00-47-271.000, 17-09-28-00-47-278.000,
 17-09-28-00-47-270.000, 17-09-28-00-47-271.000, 17-09-28-00-47-278.000,
 17-09-28-00-47-270.000, 17-09-28-00-47-271.000, 17-09-28-00-47-278.000,
 17-09-28-00-47-270.000, 17-09-28-00-47-278.000,
 17-09-28-00-47-278.000, 17-09-28-00-47-278.000,
 17-09-28-00-47-278.000, 17-09-28-00-47-278.000,
 17-09-28-00-47-28.00-47-278.000,
 17-09-28-00-47-28.00-47-278.000,
 17-09-28-00-47-28.00-47-278.000,
 17-09-28-00-47-28.00-47-278.000,
 17-09-28-00-47-28.00-47-278.000,
 17-09-28-00-47-28.00-47-28.00-47-28.000,
 17-09-28-00-47-28.00-47-28.000,
 17-09-28-00-47-28.00-47-28.000,
 17-09-28-00-47-28.000,
 19-28-00-47-28.000,
 19-28-00-47-28.0

are to be sold and redeemed together 291900224 17-09-28-00-47-279.000 \$228.26 West Clay LLC Acreage .00, Section 28, Township 18, Range 3, WENTWORTH AT WESTCLAY CONDO, Square Feet (condo) 204.00, Building J, % of Common Area, Garage: G93 0 Tradd St 17-09-28-00-47-250.000, 17-09-28-00-47-248.000, 17-09-28-00-47-249.000, 17-09-28-00-47-250.000, 17-09-28-00-47-251.000, 17-09-28-00-47-255.000, 17-09-28-00-47-250.000, 17-09-28-00-47-251.000, 17-09-28-00-47-255.000, 17-09-28-00-47-255.000, 17-09-28-00-47-257.000, 17-09-28-00-47-255.000, 17-09-28-00-47-259.000, 17-09-28-00-47-260.000, 17-09-28-00-47-261.000, 17-09-28-00-47-265.000, 17-09-28-00-47-260.000, 17-09-28-00-47-261.000, 17-09-28-00-47-265.000, 17-09-28-00-47-260.000, 17-09-28-00-47-267.000, 17-09-28-00-47-265.000, 17-09-28-00-47-260.000, 17-09-28-00-47-260.000, 17-09-28-00-47-271.000, 17-09-28-00-47-260.000, 17-09-28-00-47-270.000, 17-09-28-00-47-271.000, 17-09-28-00-47-278.000, 17-09-28-00-47-270.000, 17-09-28-00-47-271.000, 17-09-28-00-47-278.000, 17-09-28-00-47-270.000, 17-09-28-00-47-271.000, 17-09-28-00-47-278.000, 17-09-28-00-47-270.000, 17-09-28-00-47-271.000, 17-09-28-00-47-278.000, 17-09-28-00-47-270.000, 17-09-28-00-47-271.000, 17-09-28-00-47-278.000, 17-09-28-00-47-278.000, 17-09-28-00-47-278.000, 17-09-28-00-47-278.000, 17-09-28-00-47-278.000, 17-09-28-00-47-278.000, 17-09-28-00-47-278.000, 17-09-28-00-47-278.000, 17-09-28-00-47-278.000, 17-09-28-00-47-278.000, 17-09-28-00-47-278.000, 17-09-28-00-47-278.000, 17-09-28-00-47-278.000, 17-09-28-00-47-278.000, 17-09-28-00-47-278.000, 17-09-28-00-47-278.000, 17-09-28-00-47-278.000, 17-09-28-00-47-278.000, 17-09-28-00-47-278.000, 17-09-28-00-47-28-00-47-28.000, 17-09-28-00-47-278.000, 17-09-28-00-47-28-00-47-28.000, 17-09-28-00-47-28.000, 17-09-28-00-47-28-00-47-28.000, 17-09-28-00-47-28.000, 17-09-28-00-47-28-00-47-28.000, 17-09-28-00-47-28.000, 17-09-28-00-47-28-00-47-28.000, 17-09-28-00-47-28.000, 17-09-28-00-47-28.000, 17-09-28-00-47-28.000, 17-09-28-00-47-28.000, 17-

17-07-28-00-47-262.000, 17-07-28-00-47-263.000, and 17-05-28-00-47-263.000, and 17-05-28-00-47-263.000, and 17-05-28-00-47-280.000 \$228.26 West Clay LLC Acreage .00, Section 28, Township 18, Range 3, WENTWORTH AT WESTCLAY CONDO, Square Feet (condo) 205.00, Building J, % of Common Area, Garage: G94 0 Tradd St 17-09-28-00-47-247.000, 17-09-28-00-47-248.000, 17-09-28-00-47-259.000, 17-09-28-00-47-250.000, 17-09-28-00-47-250.000, 17-09-28-00-47-251.000, 17-09-28-00-47-255.000, 17-09-28-00-47-255.000, 17-09-28-00-47-257.000, 17-09-28-00-47-255.000, 17-09-28-00-47-255.000, 17-09-28-00-47-257.000, 17-09-28-00-47-261.000, 17-09-28-00-47-262.000, 17-09-28-00-47-261.000, 17-09-28-00-47-268.000, 17-09-28-00-47-260.000, 17-09-28-00-47-260.000, 17-09-28-00-47-260.000, 17-09-28-00-47-270.000, 17-09-28-00-47-260.000, 17-09-28-00-47-278.000, 17-09-28-00-47-278.000, 17-09-28-00-47-28.0

are to be sold and redeemed together 291900226 17-09-28-00-47-281.000 \$228.26 West Clay LLC Acreage .00, Section 28, Township 18, Range 3, WENTWORTH AT WESTCLAY CONDO, Square Feet (condo) 205.00, Building J, % of Common Area, Garage: G95 0 Tradd St 17-09-28-00-47-247.000, 17-09-28-00-47-248.000, 17-09-28-00-47-225.000, 17-09-28-00-47-253.000, 17-09-28-00-47-254.000, 17-09-28-00-47-255.000, 17-09-28-00-47-253.000, 17-09-28-00-47-254.000, 17-09-28-00-47-255.000, 17-09-28-00-47-259.000, 17-09-28-00-47-254.000, 17-09-28-00-47-258.000, 17-09-28-00-47-259.000, 17-09-28-00-47-263.000, 17-09-28-00-47-261.000, 17-09-28-00-47-265.000, 17-09-28-00-47-260.000, 17-09-28-00-47-261.000, 17-09-28-00-47-265.000, 17-09-28-00-47-260.000, 17-09-28-00-47-261.000, 17-09-28-00-47-265.000, 17-09-28-00-47-260.000, 17-09-28-00-47-260.000, 17-09-28-00-47-268.000, 17-09-28-00-47-260.000, 17-09-28-00-47-270.000, 17-09-28-00-47-271.000, 17-09-28-00-47-275.000, 17-09-28-00-47-276.000, 17-09-28-00-47-271.000, 17-09-28-00-47-275.000, 17-09-28-00-47-270.000, 17-09-28-00-47-271.000, 17-09-28-00-47-275.000, 17-09-28-00-47-270.000, 17-09-28-00-47-271.000, 17-09-28-00-47-275.000, 17-09-28-00-47-270.000, 17-09-28-00-47-28.000, 17-09-28-00-47-275.000, 17-09-28-00-47-270.000, 17-09-28-00-47-28.000, 17-09-28-00-47-278.000, 17-09-28-00-47-270.000, 17-09-28-00-47-28.000, 17-09-28-00-47-278.000, 17-09-28-00-47-270.000, 17-09-28-00-47-278.000, 17-09-28-00-47-270.000, 17-09-28-00-47-278.000, 17-09-28-00-47-270.000, 17-09-28-00-47-28.000, 17-09-28-00-47-278.000, 17-09-28-00-47-28.000, 17-09-28-00-47-28.000, 17-09-28-00-47-278.000, 17-09-28-00-47-28.000, 17-09-28-00-47-28.000, 17-09-28-00-47-28.000, 17-09-28-00-47-282.000, 17-09-28-00-47-283.000, and 17-09-28-00-47-284.000 are to be sold and redeemed together

are to be sold and redeemed together

291900204 17-09-28-00-47-259.000 \$228.26 West Clay LLC Acreage .00, Section 28, Township 18, Range 3, WENTWORTH AT WESTCLAY CONDO, Square Feet (condo) 205.00, Building D, % of Common Area, Garage: G73 0 Tradd St 17-09-28-00-47-247.000, 17-09-28-00-47-248.000 17-09-28-00-47-249.000, 17-09-28-00-47-250.000, 17-09-28-00-47-251.000, 17-09-28-00-47-252.000, 17-09-28-00-47-253.000, 17-09-28-00-47-254.000, 7-09-28-00-47-255.000, 17-09-28-00-47-256.000, 17-09-28-00-47-257.000 17-09-28-00-47-258.000, 17-09-28-00-47-259.000, 17-09-28-00-47-260.000, 7-09-28-00-47-261.000, 17-09-28-00-47-262.000, 17-09-28-00-47-263.000, 17-09-28-00-47-264 000 17-09-28-00-47-265 000 17-09-28-00-47-266 000 7-09-28-00-47-267.000, 17-09-28-00-47-268.000, 17-09-28-00-47-269.000, 17-09-28-00-47-270.000, 17-09-28-00-47-271.000, 17-09-28-00-47-272.000, 7-09-28-00-47-273.000, 17-09-28-00-47-274.000, 17-09-28-00-47-275.000, 17-09-28-00-47-276.000, 17-09-28-00-47-277.000, 17-09-28-00-47-278.000, 7-09-28-00-47-279.000, 17-09-28-00-47-280.000, 17-09-28-00-47-281.000 17-09-28-00-47-282.000, 17-09-28-00-47-283.000, and 17-09-28-00-47-284.000 are to be sold and redeemed together

291900205 17-09-28-00-47-260.000 \$228.26 West Clay LLC Acreag Section 28, Township 18, Range 3, WENTWORTH AT WESTCLAY CONDO, Square Feet (condo) 204.00, Building D, % of Common Area Garage: G74 0 Tradd St 17-09-28-00-47-247.000, 17-09-28-00-47-248.000 17-09-28-00-47-249.000, 17-09-28-00-47-250.000, 17-09-28-00-47-251.000, 7-09-28-00-47-252.000, 17-09-28-00-47-253.000, 17-09-28-00-47-254.000, 17-09-28-00-47-255.000, 17-09-28-00-47-256.000, 17-09-28-00-47-257.000, 7-09-28-00-47-258.000, 17-09-28-00-47-259.000, 17-09-28-00-47-260.000, 17-09-28-00-47-261 000 17-09-28-00-47-262 000 17-09-28-00-47-263 000 7-09-28-00-47-264.000, 17-09-28-00-47-265.000, 17-09-28-00-47-266.000 17-09-28-00-47-267.000, 17-09-28-00-47-268.000, 17-09-28-00-47-269.000, 7-09-28-00-47-270.000, 17-09-28-00-47-271.000, 17-09-28-00-47-272.000, 17-09-28-00-47-273.000, 17-09-28-00-47-274.000, 17-09-28-00-47-275.000, 7-09-28-00-47-276.000, 17-09-28-00-47-277.000, 17-09-28-00-47-278.000, 17-09-28-00-47-279.000, 17-09-28-00-47-280.000, 17-09-28-00-47-281.000 17-09-28-00-47-282.000, 17-09-28-00-47-283.000, and 17-09-28-00-47-284.000

are to be sold and redeemed together 291900206 17-09-28-00-47-261.000 \$228.26 West Clay LLC Acreage .00, Section 28, Township 18, Range 3, WENTWORTH AT WESTCLAY CONDO, Square Feet (condo) 204.00, Building E, % of Common Area, Garage: G75 0 Tradd St 17-09-28-00-47-247.000, 17-09-28-00-47-248.000, 17-09-28-00-47-249.000, 17-09-28-00-47-250.000, 17-09-28-00-47-251.000 17-09-28-00-47-252.000, 17-09-28-00-47-253.000, 17-09-28-00-47-254.000, 7-09-28-00-47-255.000, 17-09-28-00-47-256.000, 17-09-28-00-47-257.000, 17-09-28-00-47-258.000, 17-09-28-00-47-259.000, 17-09-28-00-47-260.000, 7-09-28-00-47-261.000, 17-09-28-00-47-262.000, 17-09-28-00-47-263.000 17-09-28-00-47-264.000, 17-09-28-00-47-265.000, 17-09-28-00-47-266.000, 7-09-28-00-47-267.000, 17-09-28-00-47-268.000, 17-09-28-00-47-269.000, 17-09-28-00-47-270.000, 17-09-28-00-47-271.000, 17-09-28-00-47-272.000, 7-09-28-00-47-273.000, 17-09-28-00-47-274.000, 17-09-28-00-47-275.000 17-09-28-00-47-276.000, 17-09-28-00-47-277.000, 17-09-28-00-47-278.000, 7-09-28-00-47-279.000, 17-09-28-00-47-280.000, 17-09-28-00-47-281.000 17-09-28-00-47-282.000, 17-09-28-00-47-283.000, and 17-09-28-00-47-284.000 are to be sold and redeemed together 291900207 17-09-28-00-47-262.000 \$228.26 West Clay LLC Acreag

291900207 17-09-28-00-47-262.000 \$228.26 West Clay LLC Acreage 0.0, Section 28, Township 18, Range 3, WENTWORTH AT WESTCLAY CONDO, Square Feet (condo) 204.00, Building E, % of Common Area, Garage: G76 0 Tradd St 17-09-28-00-47-247.000, 17-09-28-00-47-248.000, 17-09-28-00-47-229.000, 17-09-28-00-47-253.000, 17-09-28-00-47-254.000, 17-09-28-00-47-252.000, 17-09-28-00-47-253.000, 17-09-28-00-47-254.000, 17-09-28-00-47-255.000, 17-09-28-00-47-259.000, 17-09-28-00-47-254.000, 17-09-28-00-47-258.000, 17-09-28-00-47-250.000, 17-09-28-00-47-260.000, 17-09-28-00-47-261.000, 17-09-28-00-47-265.000, 17-09-28-00-47-260.000, 17-09-28-00-47-261.000, 17-09-28-00-47-265.000, 17-09-28-00-47-260.000, 17-09-28-00-47-267.000, 17-09-28-00-47-265.000, 17-09-28-00-47-260.000, 17-09-28-00-47-270.000, 17-09-28-00-47-271.000, 17-09-28-00-47-275.000, 17-09-28-00-47-270.000, 17-09-28-00-47-271.000, 17-09-28-00-47-275.000, 17-09-28-00-47-270.000, 17-09-28-00-47-271.000, 17-09-28-00-47-275.000, 17-09-28-00-47-270.000, 17-09-28-00-47-271.000, 17-09-28-00-47-278.000, 17-09-28-00-47-279.000, 17-09-28-00-47-278.000, 17-09-28-00-47-278.000, 17-09-28-00-47-279.000, 17-09-28-00-47-278.000, 17-09-28-00-47-278.000, 17-09-28-00-47-279.000, 17-09-28-00-47-278.000, 17-09-28-00-47-278.000, 17-09-28-00-47-279.000, 17-09-28-00-47-278.000, 17-09-28-00-47-278.000, 17-09-28-00-47-279.000, 17-09-28-00-47-278.000, 17-09-28-00-47-278.000, 17-09-28-00-47-270.000, 17-09-28-00-47-278.000, 17-09-28-00-47-278.000, 17-09-28-00-47-278.000, 17-09-28-00-47-278.000, 17-09-28-00-47-278.000, 17-09-28-00-47-28-00-47-28-00-47-278.000, 17-09-28-00-47-278.000, 17-09-28-00-47-28-00-47-28-00-47-28.000, 17-09-28-00-47-28.000, 17-09-28-00-47-28-00-47-28-00-47-28.000, 17-09-28-00-47-28.000, 17-09-28-00-47-28-00-47-28-00-47-28.000, 17-09-28-00-47-28.000, 17-09-28-00-47-28-00-47-28-00-47-28.000, 17-09-28-00-47-28.000, 17-09-28-00-47-28-00-47-28-00-47-28.000, 17-09-28-00-47-28.000, 17-09-28-00-47-28-00-47-28-00-47-28.000, 17-09-28-00-47-28.000, 17-09-28-00-47-28-00-47-28-00-47-28.000,

```
291900208 17-09-28-00-47-263.000 $228.26 West Clay LLC Acreage
.00, Section 28, Township 18, Range 3, WENTWORTH AT WESTCLAY
CONDO, Square Feet (condo) 204.00, Building F, % of Common Area,
Garage: G77 0 Tradd St 17-09-28-00-47-247.000, 17-09-28-00-47-248.000
     0-28-00-47-249.000, 17-09-28-00-47-250.000, 17-09-28-00-47-251.000,
17-09-28-00-47-252.000, 17-09-28-00-47-253.000, 17-09-28-00-47-254.000,
 7-09-28-00-47-255.000, 17-09-28-00-47-256.000, 17-09-28-00-47-257.000
17-09-28-00-47-258.000, 17-09-28-00-47-259.000, 17-09-28-00-47-260.000,
 7-09-28-00-47-261.000, 17-09-28-00-47-262.000, 17-09-28-00-47-263.000,
17-09-28-00-47-264.000, 17-09-28-00-47-265.000, 17-09-28-00-47-266.000,
 7-09-28-00-47-267.000, 17-09-28-00-47-268.000, 17-09-28-00-47-269.000
17-09-28-00-47-270.000, 17-09-28-00-47-271.000, 17-09-28-00-47-272.000,
 7-09-28-00-47-273.000, 17-09-28-00-47-274.000, 17-09-28-00-47-275.000,
17-09-28-00-47-276.000, 17-09-28-00-47-277.000, 17-09-28-00-47-278.000,
 7-09-28-00-47-279.000, 17-09-28-00-47-280.000, 17-09-28-00-47-281.000
17-09-28-00-47-282.000, 17-09-28-00-47-283.000, and 17-09-28-00-47-284.000
are to be sold and redeemed together
```

291900209 17-09-28-00-47-264.000 \$228.26 West Clay LLC Acreage .00, Section 28, Township 18, Range 3, WENTWORTH AT WESTCLAY

291900227 17-09-28-00-47-282.000 \$228.26 West Clay LLC Acreage .00, Section 28, Township 18, Range 3, WENTWORTH AT WESTCLAY CONDO, Square Feet (condo) 204.00, Building J, % of Common Area, Garage: G96 0 Tradd St 17-09-28-00-47-247.000, 17-09-28-00-47-251.000, 17-09-28-00-47-252.000, 17-09-28-00-47-250.000, 17-09-28-00-47-251.000, 17-09-28-00-47-255.000, 17-09-28-00-47-250.000, 17-09-28-00-47-257.000, 17-09-28-00-47-255.000, 17-09-28-00-47-250.000, 17-09-28-00-47-257.000, 17-09-28-00-47-255.000, 17-09-28-00-47-265.000, 17-09-28-00-47-260.000, 17-09-28-00-47-261.000, 17-09-28-00-47-265.000, 17-09-28-00-47-266.000, 17-09-28-00-47-261.000, 17-09-28-00-47-265.000, 17-09-28-00-47-266.000, 17-09-28-00-47-270.000, 17-09-28-00-47-265.000, 17-09-28-00-47-275.000, 17-09-28-00-47-270.000, 17-09-28-00-47-275.000, 17-09-28-00-47-275.000, 17-09-28-00-47-276.000, 17-09-28-00-47-274.000, 17-09-28-00-47-278.000, 17-09-28-00-47-276.000, 17-09-28-00-47-280.000, 17-09-28-00-47-278.000, 17-09-28-00-47-276.000, 17-09-28-00-47-280.000, 17-09-28-00-47-278.000, 17-09-28-00-47-278.000, 17-09-28-00-47-280.000, 17-09-28-00-47-278.000, 17-09-28-00-47-278.000, 17-09-28-00-47-280.000, 17-09-28-00-47-278.000, 17-09-28-00-47-278.000, 17-09-28-00-47-280.000, 17-09-28-00-47-278.000, 17-09-28-00-47-278.000, 17-09-28-00-47-280.000, 17-09-28-00-47-278.000, 17-09-28-00-47-278.000, 17-09-28-00-47-280.000, 17-09-28-00-47-278.000, 17-09-28-00-47-278.000, 17-09-28-00-47-280.000, 17-09-28-00-47-278.000, 17-09-28-00-47-280.000, 17-09-28-0

291900228 17-09-28-00-47-283.000 \$228.26 West Clay LLC Acreage .00, Section 28, Township 18, Range 3, WENTWORTH AT WESTCLAY CONDO, Square Feet (condo) 204.00, Building K, % of Common Area, Garage: G97 0 Tradd St 17-09-28-00-47-247.000. 17-09-28-00-47-248.000 -28-00-47-249.000, 17-09-28-00-47-250.000, 17-09-28-00-47-251.000, 17-09-28-00-47-252.000, 17-09-28-00-47-253.000, 17-09-28-00-47-254.000, 17-09-28-00-47-255.000, 17-09-28-00-47-256.000, 17-09-28-00-47-257.000, 17-09-28-00-47-258.000, 17-09-28-00-47-259.000, 17-09-28-00-47-260.000, 7-09-28-00-47-261.000, 17-09-28-00-47-262.000, 17-09-28-00-47-263.000, 17-09-28-00-47-264.000, 17-09-28-00-47-265.000, 17-09-28-00-47-266.000, 17-09-28-00-47-267.000, 17-09-28-00-47-268.000, 17-09-28-00-47-269.000, 17-09-28-00-47-270.000, 17-09-28-00-47-271.000, 17-09-28-00-47-272.000, 7-09-28-00-47-273.000, 17-09-28-00-47-274.000, 17-09-28-00-47-275.000, 17-09-28-00-47-276.000, 17-09-28-00-47-277.000, 17-09-28-00-47-278.000, 17-09-28-00-47-279.000, 17-09-28-00-47-280.000, 17-09-28-00-47-281.000 17-09-28-00-47-282.000, 17-09-28-00-47-283.000, and 17-09-28-00-47-284.000 are to be sold and redeemed together

291900229 17-09-28-00-47-284.000 \$228.26 West Clay LLC Acreage .00, Section 28, Township 18, Range 3, WENTWORTH AT WESTCLAY CONDO, Square Feet (condo) 204.00, Building K, % of Common Area Garage: G98 0 Tradd St 17-09-28-00-47-247.000, 17-09-28-00-47-248.000 17-09-28-00-47-249.000, 17-09-28-00-47-250.000, 17-09-28-00-47-251.000, 17-09-28-00-47-252.000, 17-09-28-00-47-253.000, 17-09-28-00-47-254.000, 17-09-28-00-47-255.000, 17-09-28-00-47-250.000, 17-09-28-00-47-250.000, 17-09-28-00-47-250.000, 17-09-28-00-47-250.000, 17-09-28-00-47-250.000, 17-09-28-00-47-250.000, 17-09-28-00-200, 17-09-28-00-200, 17-09-28-00-200, 17-09-28-00-47-200, 17-09-28-00-200, 17-09-200, 17-09-200, 17-09-200, 17-09-200, 17-09-2 17-09-28-00-47-258.000, 17-09-28-00-47-259.000, 17-09-28-00-47-260.000, 17-09-28-00-47-261.000, 17-09-28-00-47-262.000, 17-09-28-00-47-263.000, 17-09-28-00-47-264.000, 17-09-28-00-47-265.000, 17-09-28-00-47-266.000, 17-09-28-00-47-267.000, 17-09-28-00-47-268.000, 17-09-28-00-47-269.000, 7-09-28-00-47-270.000, 17-09-28-00-47-271.000, 17-09-28-00-47-272.000, 17-09-28-00-47-273.000, 17-09-28-00-47-274.000, 17-09-28-00-47-275.000, 17-09-28-00-47-276.000, 17-09-28-00-47-277.000, 17-09-28-00-47-278.000, 17-09-28-00-47-279.000, 17-09-28-00-47-280.000, 17-09-28-00-47-281.000, 17-09-28-00-47-282.000, 17-09-28-00-47-283.000, and 17-09-28-00-47-284.000 are to be sold and redeemed together

291900231 17-09-32-00-02-015.000 \$18,771.63 Klooster, Amy S Pecar Acreage .60, Section 32, Township 18, Range 3, LAUREL LAKES, Section 1, Lot 15 12086 Ashcroft Pl

291900232 17-09-36-00-13-006.000 \$3,774.12 Marsh, Deeann Acreage .00, Section 36, Township 18, Range 3, LENOX TRACE, Square Feet (condo) 1,379.00, Building 5, Phase 3, Unit 206, % of Common Area 11740 Glenbrook Ct, Unit 206

291900233 17-10-23-00-08-025.000 \$9,343.63 Yennamaneni, Rakesh Babu & Mounasri h&w Acreage .26, Section 23, Township 18, Range 4, MEADOWS AT THE LEGACY, Section 5, Lot 122, Irregular Shape 14103 Knightstown Dr W

291900235 17-13-02-02-11-014.000 \$10,684.43 Investment Management Group LLC Acreage .23, Section 2, Township 17, Range 3, APPLEWOOD ESTATES, Section 1, Lot 14 11542 Applewood Cir 291900236 17-13-04-00-01-002.000 \$8,221.42 Leyson, Natia Acreage .50,

291900236 17-13-04-00-01-002.000 \$8,221.42 Leyson, Natia Acreage .50, Section 4, Township 17, Range 3, SUTTON PLACE, Section 1, Lot 2 11458 Sutton Place Dr W

291900237 17-13-04-03-05-016.000 \$29,292.90 Hillman, Dalyn Acreage 1.70, Section 4, Township 17, Range 3, CROOKED STICK ESTATES, Section 1, Lot 4 10712 Torrey Pines Cir

291900238 17-13-05-00-06-016.000 \$20,526.53 Fenton, Stephen Acreage .80, Section 5, Township 17, Range 3, LARKSPUR PHASE I, Lot Pt 15 11557 Larkspur Ln

291900239 17-13-05-00-06-019.000 \$11,771.67 Harrison, David J Acreage 1.11, Section 5, Township 17, Range 3, LARKSPUR PHASE I, Lot 18 11593 Larkspur Ln

291900240 17-13-06-00-08-036.000 \$7,873.65 Magan, Michael T & Amy M Acreage .26, Section 6, Township 17, Range 3, PARK AT WESTON PLACE, Section 3. Lot 143 3819 Vaneuard Cir

291900243 17-13-10-00-00-042.105 \$79,638.47 Khan, Angela T & Zakir H tc Acreage 4.77, Section 10, Township 17, Range 3 9999 Ditch Rd

291900244 17-13-10-03-01-040.000 \$460.26 Cox, Suzanne Acreage .25, Section 10, Township 17, Range 3, CEDAR POINT, Lot 16A 0 Cedar Point Dr 291900245 17-14-06-04-04-032.000 \$4,801.94 Westrick, Christopher & Linda

Acreage .00, Section 6, Township 17, Range 4, JORDAN WOODS, Section 4, Lot 103 103 Jordan Ct

RL2461 Page 2 of 3

8/20/2019

# Thanks for reading Hamilton County's Hometown Newspaper

### Public Notices

### NOTICE OF REAL PROPERTY TAX SALE Hamilton County Indiana Beginning 10:00 AM, 09/19/2019 Hamilton County Government & Judicial Building, One Hamilton County Square, Noblesville 46060

Local Time 291900246 17-14-07-04-02-005.000 \$5,175.33 Thomas, Paul Michael Acreage .00, Section 7, Township 17, Range 4, LAKEWOOD GARDENS, Section 2, Lot 83 2704 Central Ct

291900247 17-13-01-03-02-008.000 \$2,513.94 Souviner, Jay A Acreage .00, Section 1, Township 17, Range 3, STECKLEY'S RESUB, Lot 7, Irregular Shape 907 E 111th St

291900248 17-13-01-03-07-029.001 \$871.54 Ketterman, Georgia Attn: Jay Kirtz Acreage 15, Section 1, Township 17, Range 3 0 E 108th St 291900249 17-13-01-04-01-021.001 \$866.62 Bruckman, Glenn & Laura

Acreage .05, Section 1, Township 17, Range 3, Additional Legal Description: Railroad CSX 0 Willowmere Dr 291900251 17-13-01-04-09-025.000 \$5,100.63 Thurman, Michael D & Barbara A Acreage .33, Section 1, Township 17, Range 3, ORCHARD ESTATES,

Lot 1 1972 Hill Valley Ct 291900253 17-13-11-04-04-008.000 \$8,110.80 Byrd, Edith A Trustee of

Lot Pt 45 0 Cornell Ave

eceived. The sale is expected to take place on or about September 18, 2019.

291900255 13-11-20-00-19-051.000 \$7,898.05 Bronstein, Kimberly A Trustee of Kimberly A Bronstein Rev Trust Acreage .19, Section 20, Township 18, Range 5, OAKS OF KRAUS SQUARE, Lot 51 14186 Refreshing Garden Ln 291900256 13-12-30-00-09-078.000 \$7,032.38 Meyer, James H Acreage .23,

Section 30, Township 18, Range 6, HUNTERS RUN, Section 1, Lot 78, Irregular Shape 13553 Eastpark Cir E

291900259 13-15-11-00-005.000 \$487.00 Carter, Quimby, Schemmel & Assoc Inc Pension Plan (33.34%); Opportunity Options Inc (33.33%); Warren E Associate Te Creation Frances (3):53-67, opportunity options in (3):55-67, which E Stibbins (25%); Warren E Stibbins MD Inc Profit Sharing Trust (8.33%) Acreage .02, Section 11, Township 17, Range 5 0 Olio Rd 291900260 13-15-11-04-01-036.000 \$433.76 Stibbins, Warren E 25%, Warren E Stibbins MD Inc Profit Sharing Trust 8 1/3% etal 66.66% see notes Attn: Scott Creation of the Starting Trust 8 1/3% etal 66.66% see notes Attn: Scott Creation of the Starting Trust 8 1/3% etal 66.66% see notes Attn: Scott Creation of the Starting Trust 8 1/3% etal 66.66% see notes Attn: Scott

Stibbins Executor Acreage 2.70, Section 11, Township 17, Range 5, HIGHLAND SPRINGS, Section 1, Block A 0 Highland Springs Dr N 291900262 19-11-20-01-06-070.000 \$4,756.86 Ayoubi, Shoaib & Shekeb Acreage .12, Section 20, Township 18, Range 5, WOODBERRY, Section 3, Lot 222 0042 Overage Decompt 18, Range 5, WOODBERRY, Section 3, Lot

332 9942 Orange Blossom Trl 291900263 19-11-29-00-14-012.000 \$5,920.36 Koldus, William T Acreage 19, Section 29, Township 18, Range 5, SWEET BRIAR, Section 5, Lot 208 13002 Turnham Ct

13002 Turnnam Ct 291900264 19-15-03-00-00-040.000 \$2,634.95 Hamilton Proper Partners I LP Attn: Harold Garrison Acreage .59, Section 3, Township 17, Range 5, PERSIMMON WOODS AT HAMILTON PROPER, Section 2, Lot 16, Irregular Shape 10897 Three Hundred Yard Dr

291900266 19-15-08-00-03-021.000 \$5,623.88 Lin, Jing Jing Acreage .27, Section 8, Township 17, Range 5, HERITAGE GREEN, Section 1, Lot 21 9902 Mapleton Ct

291900267 19-15-08-00-05-021.000 \$6,620.56 Davisson, Mark B & Cynthia L h&w 1/2 int, Kyle & Kelly Davisson h&w 1/2 jtrs Acreage .35, Section 8, Township 17, Range 5, WOODS EDGE AT WINDERMERE, Section 2, Lot 28 10465 Woods Edge Dr

10465 Woods Edge Dr 291900268 20-11-15-00-03-015.000 \$2,545.84 Armendariz, Jose Acreage .10, Section 15, Township 18, Range 5, CREEKSIDE AT CEDAR PATH, Section 3, Lot 195, Irregular Shape 14671 Fawn Hollow Ln 291900269 20-11-15-00-09-034.000 \$10,707.57 Criswell, Casey A & Colleen

Di 1900207 2011-15-00-07-05-000 310,707.57 CHSwdr, Casey Ale Concern M & Acade Strage 1.1, Section 15, Township 18, Range 5, DEER PATH, Section 6, Lot 336, Irregular Shape 15291 Wandering Way 291900270 20-11-15-00-11-015.000 \$3,551.92 Caro, Rodolfo I Acreage .19, Section 15, Township 18, Range 5, DEER PATH, Section 8, Lot 439, Irregular Sharea 15006 Wolf Euro Ch.

Shape 15296 Wolf Run Ct 291900271 20-11-15-01-01-110.000 \$5,692.60 Dodson, Lindsey N &

Matthew J w&h Acreage .11, Section 15, Township 18, Range 5, DEER PATH, Section 1, Lot 110, Irregular Shape 15215 Fawn Meadow Dr

Total Properties: 215

I hereby certify that the foregoing is a true list of lots and land returned delinquent for the nonpayment of taxes and special assessments for the time periods set forth, also subsequent delinquent taxes, current taxes and costs due thereon and the same are chargeable with the amount of tax, etc., with which they

are charged on said list. Given under my hand and seal this 21st day of August, 2019. Robin M. Mills, Auditor, Hamilton County Indian

RL2461 Page 3 of 3

8/20/2019

NOTICE TO BIDDERS Notice is hereby given that SEALED BIDS will be received: BY AND AT: Hamilton Southeastern Schools

Central Office 13485 Cumberland Road Fishers, IN 46038 (317) 594-4100 ATTN: Bill Taylor FOR THE FOLLOWING PROJECT:

Hamilton Southeastern Schools Transportation Services Restrooms Renovation UNTIL: 2:00 P.M., local time, Wednesday, September 4, 2019. RECEIPT OF BIDS FOR EACH PROJECT: Bids received after the stated time will be returned unopened. Any postal/courier service is the agent of the Bidder. Bids are to be submitted on the Bid Form as provided in the Project Manual and on Indiana State Board of Accounts Form No. 96 (revised 2013) as required by he statutes of the State of Indiana. Bidders shall also submit financial data and properly signed Affidavit of Non-Collusion as required by Form No. 96. Bids hall be submitted in a sealed envelope, marked with the name and address of the

bidder, and the project name clearly identified: BID OPENING: Bids will be opened in public and read aloud at the HSE Administration Building,13485 Cumberland Road Fishers, IN 46038 by the

Joner. PRE-BID MEETING: A Pre-bid meeting will be held for interested parties. The pre-bid meeting will be held on Wednesday, August 21, 2019, at 10:30 am at the HSE Transportation Services Building, 13337 Cumberland Road, Fishers, N 46038 (located in the metal building behind the Administration Building). The meeting will include an opportunity to tour the area of the building to be

CONTRACT TYPE:

Each project will be constructed under a Single Prime Contract with bids eceived on a lump sum basis. Each proposal shall include all labor, material, nd services necessary to complete the project in full accordance with the Construction Drawings and Project Manual.

Where trade names, brand names, or manufacturer's names are used in the roject Manual, it is for the purpose of establishing kind and quality and not or the purpose of limiting competition. Bidders may offer items or materials equal in quality and having the same durability and efficiency if the Bidder first eceives written approval from the Architect/Engineer prior to the date and time of the Bid Opening and complying with requirements indicated in Document 00 21 00, "Instructions to Bidders." The Bidder shall identify such substitutions by name, kind, and type with the Bid. A contract will be awarded to the lowest responsible and responsive bidder, complying with the conditions of the Instructions to Didders and Advantagement

omplying with the conditions of the Instructions to Bidders and Advertisements or Public Bids. The Owner, however, reserves the right to reject any and Ill bids, and waive any informalities, discrepancies, omissions, variances, or regularities in bids received in its sole discretion. If a contract is awarded, it vill be to the "lowest responsible and responsive bidder" in accordance with ndiana's Public Work Projects Act, Indiana Code 36-1-12. The bidder agrees o hold open its bid for a minimum of sixty (60) days from the date of the bid

ppening The Contract to which the Owner will be a party will contain a provision rohibiting the other party to the Contract, and their subcontractors, from ngaging in employment practice that constitutes a discrimination against a nerson because of the person's race, color, sex, religion, national origin or incestry. The successful Bidder shall provide an affidavit with each billing ssuring the Owner that this provision has not been violated BID DOCUMENTS:

Interested Prime Bidders may obtain electronic Bidding Documents at no orsof from Eastern Engineering, http://distribution.easterneering.com All other bidders may purchase electronic or printed sets directly from Eastern Engineering, 9901 Allisonville Road, Fishers, IN 46038, 1.866.884.4115. All questions concerning bidding this project shall be directed to CSO Architects, 317-848-7800. Contact Brad Krohn, bkrohn@csoinc.net or Jim Funk funk@csoinc.net

BID DOCUMENTS - REVIEW:

- Construction will be in accordance with the bid documents, which may be iewed at the following locations, as well as local plan rooms
- 1. Hamilton Southeastern Schools Administration Building
  - 13485 Cumberland Road Fishers, IN 46038
- 2.
- CSO Architects 8831 Keystone Crossing
- Indianapolis, Indiana 46240 317-848-7800

BID SECURITY: Each bid shall be accompanied by a bid security for five bercent (5%) of the base bid in the form of a certified check or a bid bond. Bid onds shall be executed by the bidder and a surety company qualified to do business in the State of Indiana. The check or bid bond shall be made payable

#### therefrom the premium bid, if any, and adding thereto the discount bid, if any. Although not a term of sale, it is requested that each bid show the net dollar interest cost to final maturity and the net effective average interest rate on the entire issue. No conditional bid or bid for less than 98.25% of the face value of said BANs will be considered. The right is reserved to reject any and all bids. If no satisfactory bids are received at the time and on the date fixed for the sale, the sale may be continued rom day to day thereafter without further advertisement for a period of thirty (30) days, during which time no bid which provides a higher net interest cost to the Issue than the best bid received at the time of the advertised sale will be considered. Each bid must be on the bid form provided by the Issuer which shall be enclosed in a sealed envelope addressed to the Clerk-Treasurer of the Town of Atlanta, Indian and marked "Bid for Town of Atlanta, Indiana Sewage Works Bond Anticipation Notes, Series 2019." The winning bidder will be notified and instructed to submit a good faith deposit which may consist of either a certified or cashier's check or wire transfer in the amount of \$25,000. If a check is submitted, it shall be drawn on a

good fails deposit which hav consist of entire a certified of cashiel's check of while ransfer in the another of \$25,000. If a check is submitted, it shall be bank or trust company which is insured by the Federal Deposit Insurance Corporation and shall be submitted to the Issuer (or the successful bidder shall wire transfer the deposit amount as instructed by the Issuer) not later than 3:30 p.m. (Eastern Standard Time) on the second business day after the date of the award. In either case, the deposit shall be payable to the "Town of Atlanta, Indiana" and shall be held as a guaranty of the performance of the bid. No interest on the deposit will accrue to the successful bidder. In the event the successful bidder fails to honor its accepted bid, the deposit will be retained by the Issuer. The deposit will be applied to the purchase price of the BANs. The successful bidder will be required to make payment for the BANs in Federal Reserve funds or other immediately available funds and accept delivery of the BANs within five (5) days after being notified that the BANs are ready for delivery. Each bidder agrees by submission of its bid to assist the Issuer in establishing issue price of the BANs. It is anticipated that the BANs will be ready for delivery. the Issuer in establishing issue price of the BANs. It is anticipated that the BANs will be ready for delivery within thirty (30) days of the sale date, and if not ready for delivery within forty-five (45) days after the sale date, the purchaser shall be entitled to rescind the sale and obtain the return of the good faith deposit. The successful bidder will be required to certify as to the price at which a substantial amount of BANs was reoffered to the public, if the BANs are reoffered. The opinion of Bose McKinney & Evans LLP, bond counsel, of Indianapolis, Indiana, approving the legality of said BANs, together with a transcript of the BAN proceedings, and closing certificates in the usual form showing no litigation, will be furnished to the successful bidder at the expense of the Issuer.

TOWN OF ATLANTA, INDIANA

NOTICE OF INTENT TO SELL BANS

Upon not less than twenty-four (24) hours' notice given by telephone by the Clerk-Treasurer of the Town of Atlanta, Indiana (the "Issuer"), or her designee, the Issuer will receive by mail at the offices of the Issuer's financial advisor, Therber Brock & Associates, LLC, 11550 North Meridian Street, Suite 275, Indianapolis, Indiana 46032 (the "Financial Advisor"), and consider bids for the purchase of the following described BANs (or in the alternative, bids may be submitted via facsimile transmission, Attention: Steve Brock (317) 686-9102 or via E-Mail at steve.brock@therberbrock.com). Any person interested in submitting a bid for the BANs must furnish in writing to the Issuer, c/o its Financial Advisor, at the aforementioned address, fax number or E-Mail Address, on or before 11:00 a.m. (Eastern Standard Time

September 16, 2019, the person's name, address and telephone number and if desired, a fax number or E-Mail address. The Issuer's representative or its designee will notify (or cause to be notified) each person so registered of the date and time bids will be received not less than twenty-four (24) hours before the date and time

At the time designated for the sale, the Issuer will receive and consider bids for the purchase of the BANs of the Issuer designated as "Town of Atlanta, Indiana Sewage Works Bond Anticipation Notes, Series 2019", in the aggregate principal amount of \$250,000 ("BANs"). Each bid must be for not less than all of the BANs described herein. Bidders may bid a discount not to exceed 2.0% of the face amount of the BANs. The BANs will bear interest at a rate or rates not to exceed 4.0% per annum (the exact interest rate or rates will be determined by bidding). Interest will be calculated on a 30/360-day basis and will be payable on the maturity date of

the BANs (or the date of redemption if redeemed prior to maturity). Said BANs will be dated the date of delivery, will be in the denominations of \$1,000 or integral multiples thereof and will mature 20 months from their date of delivery (anticipated date of delivery is September 26, 2019).

At the request of the successful bidder, the BANs may be issued as fully registered BANs in book entry only form, registered in the name of Cede & Co., as nominee for The Depository Trust Company, New York, New York ("DTC"). In such case, the successful bidder is expected to apply to DTC to make such BANs depository

Principal and interest is payable at the office of a registrar and paying agent to be designated by the Issuer. The BANs will be issued in fully registered form. Each bid must be for all of said BANs and must state the rate or rates of interest in multiples of 1/8, 1/20 or 1/100 of 1%. The award will be made to the bidder

omplying with the terms of sale and offering the lowest net interest cost to the Issuer, to be determined by computing the total interest on the BANs and deducting

The BANs are redeemable at the option of the Issuer on any date, on twenty (20) days' notice, in whole or in part, at face value with no premium.

of sale. The notification shall be made by telephone at the number furnished by such person and also by fax or E-Mail, if a fax number or E-Mail address has been

CUSIP identification numbers may be printed on the BANs if requested by the successful bidder; provided, however, that neither the failure to print such numbers on any BAN nor any error with respect thereto shall constitute cause for failure or refusal by the successful bidder therefor to accept delivery of and pay for the BANs in accordance with the terms of its bid. No CUSIP identification number shall be deemed to be a part of any BAN or a part of the contract evidenced thereby, and no liability shall hereafter attach to the Issuer or any of its officers or agents because of or on account of such numbers. All expenses in relation to the printing of CUSIP identification numbers on the BANs shall be paid for by the Issuer; provided, however, that the CUSIP Service Bureau charge for the assignment of said numbers shall be the responsibility of and shall be paid for by the successful bidder. The successful bidder will also be responsible for any other fees or expenses it incurs in The BANs are being issued under the provisions of Indiana Code 36-9-23 and 5-1-14-5 for the purpose of providing funds (i) for the preliminary expenses incurred b

It is the for the construction of additions, extensions and improvements to the sewage works system of the Issuer and (ii) to pay costs of issuance of the BANs. The BANs will be payable solely from waterworks revenue bonds to be issued by the Issuer pursuant to the ordinance which authorizes the issuance of the BANs. In the opinion of Bose McKinney & Evans LLP, bond counsel, under the federal statutes, decisions, regulations and rulings existing on this date, the interest on the BANs is excludable from gross income for purposes of federal income taxation. The BANs are subject to the Internal Revenue Code of 1986 as in effect on the date of their issuance ("Code") which imposes limitations on the issuance of obligations such as the BANs income for federal atx law. The Issuer has covenanted to comply with those limitations to the extent required to preserve the exclusion of interest on the BANs from gross income for federal income tax purposes. The Issuer has designated the BANs for purposes of Section 265(b) of the Code to qualify for the \$10,000,000 annual exception from the 100% disallowance, in the case of banks and other financial income tax attiction for interest on preserve the exclusion of interest on the BANs from gross income for federal income tax purposes. The Issuer has designated the BANs for purposes of Section 265(b) of the Code to qualify for the \$10,000,000 annual exception from the 100% disallowance, in the case of banks and other financial income tax purposes. inancial institutions, of the deduction for interest expense allocable to tax-exempt obligations

The Issuer has prepared a Term Sheet relating to the BANs. A copy of the Term Sheet may be obtained from the Financial Advisor. Information concerning the Issue nay be obtained from the Financial Advisor. Dated this 15th day of August, 2019.

/s/ Jennifer Farley, IAMC, CMC Clerk-Treasurer Town of Atlanta, Indiana 8/19/2019, 8/26/2109

STATE OF INDIANA	)	IN THE HOWARD CIRCUIT COURT	
	) SS:		Lennar Homes of Indiana, I
COUNTY OF HOWARD	)	Cause No. 34C01-1711-JP-00185	IN 46240) is submitting an NC
IN RE THE PATERNITY OF:		)	Department of Environmental I
BRAYDEN KIEFER		)	requirements of The City of Fis
b/n/f DARIN KIEFER,		)	as the requirements of 327 IAC
Petitioner,		)	activities for the following proj
VS.		)	the project is located in the Sou
TIFFANY BROWN,		)	Range 6 East, south of the inter
Respondent.		)	Parkway. Construction activity

NOTICE OF PETITION TO MODIFY SUPPORT

by Miller Surveying requests that approval be granted to a Conditional Use application pursuant to UDO §10.0.7 and §8.D.2.D to permit Parking as a

Principal Use in an I-2 (Heavy Industrial) zoning district and Variances of

Development Standards pursuant to UDO §10.0.7.C, §12.0.5.C, §12.0.5.D.2, and

§10.0.4.D.1 to permit a) Parking as a Principal Use to be established without

a legal encumbrance instrument; b) construction of a fence in lieu of perimeter

parking lot landscaping; c) a parking area without curbing on the property

Written suggestions or objections relative to the application above may

be filed with the Department of Planning and Development, at or before such neeting, and will be heard by the Noblesville Board of Zoning Appeals.

Interested persons desiring to present their views, either in writing or verbally, will have an opportunity to be heard at the above-mentioned time and place.

Noblesville Board of Zoning Appeals. A copy of the proposal is on file in the

This hearing may be continued from time to time as found necessary by the

Department of Planning and Development at 16 South 10th Street, Suite 150 and

nay be reviewed during regular office hours: 8:00 a.m. to 4:30 p.m. A copy of

the file may also be viewed on the Department of Planning website, http://www.

clicking the icon on the map relating to this location and selecting the application

cityofnoblesville.org/planning, by clicking the Boards & Committees button

located at 0 S 8th Street.

naterials link

Sarah Reed, Secretary

Noblesville Board of Zoning Appeals

RL2567

nc. (9025 N. River Road, Suite 100, Indianapolis, DI letter to notify the City of Fishers and the Indiana Management of our intent to comply with the shers Stormwater Management Ordinance, as well C 15-5, to discharge stormwater from construction ject: Whelchel Springs Section 5. More specifically, theast Quarter of Section 31, Township 18 North, rsection of Cyntheanne Road and Southeastern

PUBLIC NOTICE

Parkway. Construction activity is scheduled to commence in August 2019 and construction should be completed by August 2024. Run-off from the project site will discharge to Fall Creek. Questions or comments should be directed to:

А9

Notice is hereby given that on the 31st day of January, 2019, I filed in the office of the Howard County Circuit Court an Emergency Petition To Modify Parenting Time / Petition To Suspend Parenting Time of the minor child of the parties. The Petition will be heard by the Court on the 27th day of September, 2019, at 9:00 a.m. You must appear at the hearing to file any objections you may have to the proposed custody modification. If you fail to do so, the Court will allow the Petition to be granted and you will be foreclosed from challenging or objecting to the modification at any later date. Tiffany Brown RESPONDENT Debbie Stewart	Keith Lash         Lennar Homes of Indiana, Inc.         9025 N. River Road, Suite 100         Indianapolis, IN 46240         (317) 659-3200         RL2563         8/19/2019    OFFICIAL NOTICE OF SPECIAL MEETING OF THE SHERIDAN TOWN COUNCIL Notice is hereby given that the Sheridan Town Council will have a Special Meeting at 6:00 pm on Wednesday, August 21, 2019 at the Sheridan Town Hall,	to the Hamilton Southeastern Schools. Should a successful Bidder withdraw the bid, or fail to execute a satisfactory Contract, the Owner may then declare the Bid deposit forfeited as liquidated damages. PERFORMANCE BOND AND LABOR AND MATERIAL PAYMENT BOND: The Bidder receiving the award shall furnish an approved Performance Bond and a Labor and Materials Payment Bond for 100% of the contract amount, which shall cover faithful performance of the Contract and the payment of all obligations. The cost of the bonds shall be at the expense of the Bidder and be included in the Bidder's bid. The bonds shall be executed by a surety company approved by the Owner and qualified to do business in the State of Indiana.
CLERK, HOWARD CIRCUIT COURT Craig A. Dechert 26029-34 217 N. Main St. PO Box 667 Kokomo, IN 46903-0667 765-459-0764	located at 506 South Main Street, Sheridan, IN 46069. They will be having a budget session to work on the 2020 Budgets for the Town. Sheridan Town Council <i>RL2562</i> 8/16/2019 29D01-1908-EU-000323 ALTMAN, POINDEXTER & WYATT LLC	RL2550       8/12/2019, 8/19/2019         SUMMONS - SERVICE BY PUBLICATION         STATE OF INDIANA       )       IN THE HAMILTON         )SS:       CIRCUIT COURT         COUNTY OF HAMILTON       )       CAUSE NO. 29C01-1907-MF-006494
RL2569         8/19/2019, 8/26/2019, 9/2/2019           TO THE OWNERS OF THE WITHIN DESCRIBED REAL ESTATE AND ALL INTERESTED PARTIES NOTICE OF SHERIFF'S SALE           By virtue of a certified copy of a decree to me directed from the Clerk of Superior Court of Hamilton County, Indiana, in Cause No. 29D02-1906-MF-005382 wherein PNC Bank, National Association Successor-in-Interest to National City Bank of Indiana was Plaintiff and R-C-D Properties, Inc.; Robby Rausch; and Fifth Third Bank Successor in Interest to Peoples Bank were Defendants, requiring me to make the sum as provided for in said Decree with interest and cost, I will expose at public sale to the highest bidder, on the 27th day of September, 2019, at the hour of 1:00pm or as soon thereafter as is possible, at the location of the subject property	Anne Hensley Poindexter 90 Executive Drive, Suite G Carmel, IN 46032 (317)350-1000 NOTICE OF UNSUPERVISED ADMINISTRATION In the Superior Court of Hamilton County, Indiana. Notice is hereby given that Gloria Kaye Westcott was on the 8 day of August, 2019, appointed Personal Representative of the Estate of George Westcott, deceased, who died on the 17th day of March, 2019. All persons who have claims against this Estate, whether or not now due, must file the claim in the office of the clerk of this Court within three (3) months from the date of the first publication of this notice, or within nine (9) months after the Decedent's death, whichever is earlier, or the claims will be forever barred.	LAKEVIEW LOAN SERVICING, LLC       )         PLAINTIFF,       )         VS.       )         THOMAS C. CLARK, BEACON POINT HOMEOWNERS         ASSOCIATION,       )         STATE OF INDIANA DEPARTMENT OF REVENUE, UNITED STATES       )         OF AMERICA       )         DEFENDANT(S)       )         NOTICE OF SUIT       )         The State of Indiana to the Defendants above-named, and any other person         who may be concerned:       You are notified that you have been sued in the Court above named.         The nature of the suit against you is: Foreclosure of mortgage and termination
<ul> <li>with the common address of 10831 Ruckle Street, Indianapolis, Indiana 46280</li> <li>fee simple of the whole body of Real Estate in Hamilton County, Indiana. Lot 42 in College Heights, 3rd Section, an addition in Hamilton County, Indiana, as per plat thereof recorded in Plat Book 2 page 64, and corrected by Miscellaneous Record 53 page 403, in the office of the Recorder of Hamilton County, Indiana</li> <li>More commonly known as 10831 Ruckle Street, Indianapolis, Indiana 46280</li> <li>Parcel No.: 29-13-02-404-014.000-003</li> <li>Together with rents, issues, income, and profits thereof, said sale will be made without relief from valuation or appraisement laws.</li> <li>"Subject to all liens, encumbrances and easements of record not otherwise extinguished in the proceedings known as Cause 29D02-1906-MF-005382 in the</li> </ul>	Dated at Noblesville, Indiana, this 8 day of August, 2019. <u>Kathy Kreag Williams</u> Clerk of the Superior Court for Hamilton County, Indiana <u>RL2564</u> 29D01-1908-EU-000329 Sarah J. Randall, #26898-29 Church Church Hitle + Antrim Two North Ninth Street Noblesville, IN 46060 (317)773-2190; FAX (317) 773-5320 <u>NOTICE OF ADMINISTRATION</u>	of your interest, if any, in the real property located at: 14777 Beacon Park Drive, Carmel, IN 46032 and to the following Defendants whose whereabouts are unknown: Beacon Point Homeowners Association, and all other persons claiming any right, title, or interest in the within described real estate by, through or under them or any other person or entity, the names of all whom are unknown to the Plaintiff In addition to the above named Defendants being served by this summons there may be other Defendants who have an interest in this lawsuit. If you have a claim for relief against the Plaintiff arising from the same transaction or occurrence, you must assert it in your written answer. You must answer the Complaint in writing, by you or your attorney, within thirty (30) days commencing the day after final publication of this notice, and if
Superior Court of the County of Hamilton, Indiana."         Dennis J. Quakenbush II         Sheriff of Hamilton County, Indiana         Taylor M. Hamilton No. 30338-10         Charles J. Otten No. 34142-10         Morgan Pottinger McGarvey         401 South Fourth Street, Suite 1200         Louisville, Kentucky 40202         Attorneys for Plaintiff         The Sheriff's Department does not warrant the accuracy of the street         address published herein         RL2568       8/19/2019, 8/26/2019, 9/2/2019	In the Superior Court of Hamilton Courty, Indiana. Notice is hereby given that Darlene Cline was, on August 13, 2019 appointed Personal Representative of the Estate of THOMAS JAY MCALLISTER, deceased, who died July 11, 2019. All persons who have claims against this Estate, whether or not now due, must file the claim in the office of the Clerk of this Court within three (3) months from the date of the first publication of this Notice, or within nine (9) months after the decedent's death, whichever is earlier, or the claims will be forever barred. Dated at Noblesville, Indiana on August 13, 2019. <u>Kathy Kreag Williams</u> Clerk of the Superior Court of Hamilton County, Indiana <i>RL2566</i> 8/19/2019, 8/26/2019	you fail to do so a judgment will be entered against you for what the Plaintiff has demanded. ATTEST: <u>Kathy Kreag Williams</u> Clerk, Hamilton County Circuit Court Respectfully submitted, David M. Bengs, #16646-20 Email: dbengs@mlg-defaultlaw.com Jennifer L. Snook, #30140-45 Email: jsnook@mlg-defaultlaw.com Attorney for Plaintiff MARINOSCI LAW GROUP, P.C.
NOTICE TO PROPERTY OWNERS OF PUBLIC HEARING Board of Zoning Appeals City of Noblesville, Indiana This notice is to inform you of a Public Hearing that will be held by the Noblesville Board of Zoning Appeals on the 9th day of September, 2019. This hearing, to discuss application BZNA-0033-2019, BZNA-0034-2019, BZNA-0046-2019, will begin at 6:00 p.m. in the Common Council Chambers, Noblesville City Hall at 16 South 10th Street. The application submitted	NOTICE TO PROPERTY OWNERS OF PUBLIC HEARING Board of Zoning Appeals City of Noblesville, Indiana This notice is to inform you of a Public Hearing that will be held by the Noblesville Board of Zoning Appeals on the 9th day of September, 2019. This hearing, to discuss application BZNA-0087-2019, BZNA-0088-2019, BZNA-0089-2019, will begin at 6:00 p.m. in the Common Council Chambers, Noblesville City Hall at 16 South 10th Street. The application submitted by	455 West Lincolnway, Ste. B Valparaiso, IN 46385 Telephone: (219) 386-4700 NOTICE: MARINOSCI LAW GROUP, P.C., IS A DEBT COLLECTOR, THIS IS AN ATTEMPT TO COLLECT A DEBT AND ANY INFORMATION OBTAINED WILL BE USED FOR THAT PURPOSE. RL2552 8/12/2019, 8/19/2019, 8/26/2019

RL2552	8/12/2019, 8/19/2019, 8/26/2019
State of Indiana Hamilton Superior Court In Re the Estate of: Marilyn J. Lightfoot Decedent	Cause No. 29D03-1907-ES-000312
	Notice of Estate

Administration-Publication Notice is given that on this date, Jeffrey D. Lightfoot was appointed Personal Representative of the Hastate of Marilyn J. Lightfoot, who died on March 31, 2019 All persons who have claims against this estate, whether or not now due, must ile their claims in the office of the Clerk of this Court within three (3) months from he date of the first publication of this Notice, or within nine (9) months after the lecedent's death, whichever is earlier, or the claims will be forever barred. Dated and signed at Noblesville, Indiana, on August 9, 2019

Mark J. Phillipoff JONES OBENCHAIN, LLP 600 KeyBank Building 202 S. Michigan St Post Office Box 4577 South Bend, Indiana 46634-4577 574.233.1194 | 574.233.8957 Fax mip@jonesobenchain.com

Kathy Kreag Williams

Hamilton County Superior Court 3 N. 8th Street, #292 Noblesville, Indiana 46060 Phone: (317) 776-8589 RL2565

Thanks for reading The Hamilton County Reporter

RL2573

8/19/2019

8/19/2019 lerk

**BZNA-0089-2019**, will begin at 6:00 p.m. in the Common Council Chambe Noblesville City Hall at 16 South 10th Street. The application submitted by ... requests that approval be granted to Variances of Development Standards pursuant to UDO §Table 8.B and § 9.B.2.C.1.c, §9.B.2.C.1.a, § 9.B.2.C.1.b to ermit an existing accessory structure that requires a) the reduction of the side ard setback in the R1 (Low Density Single Family Residential) zoning district, b) an increase in the maximum size of an accessory structure allowed and c) in increase in the the maximum height allowed for an accessory structure and he waiver of the regulation that the accessory structure cannot be taller than rimary residence on the property located at 422 Thurston Drive.

Written suggestions or objections relative to the application above may be filed with the Department of Planning and Development, at or before such neeting, and will be heard by the Noblesville Board of Zoning Appeals. interested persons desiring to present their views, either in writing or verbally, vill have an opportunity to be heard at the above-mentioned time and place.

This hearing may be continued from time to time as found necessary by the Noblesville Board of Zoning Appeals. A copy of the proposal is on file in the Department of Planning and Development at 16 South 10th Street, Suite 150 and hay be reviewed during regular office hours: 8:00 a.m. to 4:30 p.m. A copy of the file may also be viewed on the Department of Planning website, http://www. ityofnoblesville.org/planning, by clicking the Boards & Committees button licking the icon on the map relating to this location and selecting the application naterials link

Noblesville Board of Zoning Appeals Sarah Reed, Secretary

8/19/2019, 8/26/2019

#### Sports

# Football scrimmages County teams get back on the field

Reporter photo by Richie Hall

After a long wait, Indiana high school football players were finally back on the field Friday night. Teams around the state participated in controlled scrimmage, their first chance to see how they measure up against an opponent. Noblesville traveled to North Central of the Metropolitan Conference, where they scrimmaged against a Panthers team that is ranked No. 7 in the IFCA's Class 6A pre-season poll. The Millers played well against NC, making some big plays such as this one by Carson Sanders (9) who goes up to make a catch for a touchdown. Noblesville will open its season this coming Friday by taking on Cathedral, the No. 2 team in Class 5A.

A10





Reporter photo by Kirk Green In Sheridan, there is no such thing as "just a scrimmage" when it comes to football. The Blackhawks have a tradition on the field, and Sheridan began the 2019 chapter when it hosted Crawfordsville for a scrimmage at Bud Wright Stadium. Wright, pictured on the far left, started his 54th season of coaching the Blackhawks (and 55th overall). He recruited Jeff Purkey (center), who played on Sheridan's 1984 state championship team, to take the helm of the offensive line. Also pictured is Silas DeVaney (15), a 6-1 sophomore who played varsity as a freshman. The 'Hawks open their season this coming Friday at Western Boone.

Westfield also took on a MIC team during its Friday scrimmage, hosting 6A No. 10 Ben Davis at Riverview Health Stadium. The Shamrocks, who are receiving votes in the 6A poll, started off the series well, including a touchdown from sophomore Micah Hauser (22). He is shown being congratulated by Levi Kaster (81) and Ross Krieg (77). Westfield returns to Riverview Health Stadium this coming Friday to host Harrison for opening week.

Reporter photo by Richie Hall



# Sheridan Horseshoe League results

The Sheridan Horseshoe League hosted an open tour- ing on all cylinders. nament sponsored by Ashpaugh Electric. Ashpaugh was pot.

the league using the count all handicap scoring. The ond place is Deem Electric, who took eight out of 10 games league paid out the top three pitchers from that day. Noblesville's own Bryan Wilbur took first while starting the 71. Carry on Main has come back despite starting slow in day pitching hot. In second place was Sheridan's Susan the first half; it took 6.5 out of 10 games. Doug McKinney Dwigans, who had a great day and came back after a sluggish Game 1. In third place was also a Sheridan native, The pitchers are ready to fight for top team in the league Greg Emery. He pitched a solid tournament and was fir- and everyone is excited.

Meanwhile in league weekly results, the second half of very generous and donated extra money to the winner's the season started and placements from the first half have changed. Price Heating has taken first place with the help Pitchers from Central Indiana came and pitched with of Mitch Dwigans, who had the best actual series. In secwith Mike Milcoff leading the night with an actual game of helped his team out with the best handicap game of 132.

#### ACTUAL GAMES

Mike Milcoff	71
Greg Emery	70

#### HANDICAP GAMES

Doug McKinney 132 Michael Milcoff 130

#### **ACTUAL SERIES**

Mitch Dwigans	203
Greg Emery	198
Mike Milcoff	195

#### HANDICAP SERIES

Jeff Ogle 367 Doug McKinney 363 Sam Gibbons 360





### Sports

Fishers won a dual meet with Cathedral 180-203 on

Caitlyn Kim led the Ti-

Wednesday.

56.

43.

Bear Slide.

vold 49.

Caldwell 44, Brenneman

45, Deibel 45 and Sommer-

Westfield defeated No-

Wind. The Shamrocks' Av-

scores were Burt 46, Ze-

In a Thursday JV meet,

# Week of Aug. 19, 2019

# Girls golf Westfield wins at Chippendale

## GC's Pfefferkorns co-medalists at Ben Davis Invite

vitational Saturday at Chip-Russiaville.

The Shamrocks scored a 318 to take the first-place trophy. Jocelyn Bruch was the individual medalist with a five under par 68, Allie Hildebrand carded a personal best 80 to finish in fourth, and Natalie Shupe scored 83 to take seventh. Other Westfield scores were Sophie McGinnis 87 and Grace Snyder 89.

"I'm really proud of our team today," said Sham-rocks coach Trevor Neu. "They all battled hard the entire day and we put up a good team score. Jocelyn had another great day and is now -10 in her first two tournaments. Allie Hildebrand had a great day shooting a personal best and managing the course well."

Hamilton Southeastern finished third as a team with 349, while Fishers took sixth place with 368. Individual scores were unavailable

Noblesville sent a junior varsity team up to Chippendale, and it finished 10th with a 398. Millers scores were Bergan Zebrauskas 88, Sydney Peck 102, Ellen Bennett 104, McKenzie Bennett 104 and Mia Price 128.

Also on Saturday, Noblesville had two team compete at the Lapel Invitational at Edgewood Golf Club.

The Miller Black team finished fourth with a 337. Noblesville scores were Caroline Whallon 82, Sarah Brenneman 83, Ellie Karst 86, Taylor Caldwell 86 and Mia Sommervold 96.

The Miller Gold team

The Westfield girls golf the Zionsville Invitational team won the Western In- at the Golf Club of Indiana.

The Greyhounds totaled pendale Golf Course in 309, right behind first-place Homestead's 307. Kuc led Carmel with a 73. Coach Kelly Kluesner said she was "super proud of Katie," who took third place individually.

Other Greyhound scores were Elizabeth Hedrick 77, Nguyen 78, Ava Hedrick 81 and Longstreth 81.

Carmel also had a junior last Tuesday at Harbour varsity team at GCI, and it Trees. finished with a 393. Scores were Reiter 92, Chloe Tapnio 93, Grace Ackerman 104, Meredith Berglund 104 and Sophie Cassidy 105.

"It was a great day for 42, Caldwell 42 and Deibel us," said Greyhounds coach Kelly Kluesner. "All the girls played well. We stayed ville beat New Palestine away from big numbers."

#### EARLIER MEETS

Carmel hosted Noblesville last Wednesday at Prairie View Golf Club, and the Greyhounds won the dual meet 158-190. Carmel's Kuc was the meet medalist with a 36, while Ava Hedrick was next in line by scoring 39. Other scores for the 'Hounds ery Brooks was the meet were Nguyen 41, Longstreth 42, Elizabeth Hedrick 45 and Reiter 47.

the Millers with a 46. Ellie Karst, Sarah Brenneman and Bella Deibel all carded opening match on Thurs-48s, while Taylor Caldwell day, beating Crawfordsand Mia Sommervold both ville 191-200. had 51s.

brauskas 46, Stutz 49 and Caroline Whallon led Leming 52.

University won its

See Golf... Page A12



Westfield won the Western Invitational Saturday at Chippendale Golf Course in Russiaville. The Shamrocks scored 318 as a team, with Jocelyn Bruch's



placed fifth with 361. Scores were Bella Deibel 81, Sophi Stutz 88, Erin Burt 93, Rylee Knedall 99 and Emma Leming 101.

Guerin Catholic finished a close second at the Ben Davis Invitational Saturday.

The Golden Eagles and the host Giants each finished with a team score of 327, but Ben Davis won the championship on the fifth-woman score. Guerin Catholic's Angelica Pfefferkorn and Christina Pfefferkorn both carded 71s and shared individual medalist honors.

Other Golden Eagles scores were Audrey Kunce 92, Jenna Rust 93 and Jenny Zerla 102.



Guerin Catholic's Angelica Pfefferkorn and Christina Pfefferkorn were the co-medalists at the Ben Davis Invitational on Saturday. Both Carmel also got a run- Pfefferkorn sisters carded scores of 71 and helped ner-up finish on Saturday, at the Golden Eagles team to a runner-up finish.



Sports

# Volleyball

# Carmel, Westfield get comeback wins

day with an all-county match between Carmel and Fishers at the Tiger Den.

down to beat Fishers 19-25, 21-25, 25-22, 25-22, 15-12. Macarty McQueen led Carmel with 12 kills, while Gabby Smith put down eight kills. Anne Lesure handed out 21 assists, with Ella Bostic handing out 10. The Greyhounds' defense was led by Maria Zweig with 23 digs, followed match to Greenfield-Central on Saturday, by Lesure with 16 and Lexi Brehl with 15.

press time.

Westfield also got a comeback victory on Saturday, defeating Lawrence North 24-

The volleyball season opened on Satur- 26, 20-25, 25-19, 25-15, 15-13 at the Wildcats' gymnasium.

"Props to our middles today for open-The Greyhounds came from two sets ing everyone up, resulting in multiple players in double digit kills," said Shamrocks coach Sandra Burks. Fantastic demeanor fighting back and taking control of the match."

> Hamilton Heights dropped a four-set 25-18, 23-25, 25-23, 25-23.

Lexi Hayden hit seven kills for the Stats for Fishers were unavailable at Huskies, with Kelsey Smith dishing out 13 assists. Kami Skiles began her high school career with strong blocking.

Heights' junior varsity fell in straight sets, 25-16, 25-18.

# HSE boys soccer wins opener

The Hamilton Southeastern boys soccer team won its opening game of the season on Saturday, beating Mount Vernon 2-0.

Neel Wetzel and Brendan Hench both scored goals for the Royals.

# Golf

liams, a state qualifier last year, was the meet Municipal Golf Course. medalist with a one over par 37, followed by freshman Kelsey DuBois with a 47.

Hamilton Heights dropped a dual meet Rickey 54 and Kaylee Rhoton 59.

## from Page A11

Trailblazers sophomore Becky Wil- to Tipton, 175-192 Thursday at the Tipton

Sydni Zebrauskas led the Huskies with a 44, followed by Alyx Harley 47, Ellie Arrowood 48, Rebekah Steffen 53, Anna



Reporter photo by Kirk Green

Westfield's Kenzie Daffinee goes up to hit the ball during the Shamrocks' match at Lawrence North on Saturday. Westfield came back to win the match in five sets.



I was born and raised right here in Noblesville. I grew up in a home without domestic violence or assault - it wasn't something I saw, or even heard about. But when I was introduced to Prevail of Central Indiana, I was shocked by the number of individuals who are affected by domestic violence. In 2018 alone. Prevail helped more than 4,000 clients in Hamilton County. (Nearly 80 percent of clients are women and children.) Prevail is strictly confidential, and since their core values include integrity and respect, they provide their services at no charge. Domestic violence and abuse are hard topics to discuss, so you don't often hear about them. But at Tom Wood Volkswagen in Noblesville, we're breaking the taboo and raising awareness for Prevail, an organization that helps families in Hamilton County. - Mike Bragg, GM of Tom Wood Volkswagen in Noblesville

The Volkswagen Tiguan. The not-so-compact, compact SUV

bring home a new car for

LED headlights with Adaptive Front-lighting System (AFS) These available headlights

**Turbocharged engine packing** 184 horsepower is a lot of fun. It's also fuel-efficient.

**Hands-free Easy Open** nd Easy Close liftgat

A12

#### **To help Hamilton County** families affected by domestic violence and sexual abuse, you can donate the following items:

- Art supplies (for children to journal and express their emotions)
- Bottled water (8 oz. bottles, preferably)
- Individually packaged snacks
- Gas cards (many women have no access to funds after fleeing their abuser)

You can drop off items at Tom Wood Volkswagen in Noblesville, located at 14701 Tom Wood Way. You can also donate directly to Prevail of Central Indiana by visiting Prevailinc.org.

move with your turns to help you see what's ahead.

Safety cage Front and rear crumple zones help absorb crash energy, while a rigid safety cage helps deflect it away from the driver and passengers.

6 years/72,000 miles (whichever occurs first) New Vehicle Limited Warranty on MY2018 and newer VW vehicles, excluding e-Golf. See owner's literature or dealer for warranty exclusions and limitations.

Cargo capacity We've given it plenty of cargo room, some 73.5 cubic feet in the 5-seater model when you fold down the rear seats.

## The People First Warranty<sup>.</sup>

6 Years/72,000 Miles · Transferable Bumper-to-Bumper · Limited Warranty





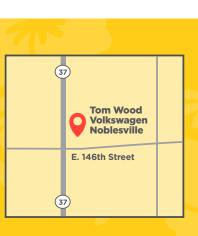
nt of the Board), Michelle Corrao (Assistant Director); om Wood Noblesville: Mike Bragg (General Manager)

## Care • Committment • Convenience

Tom Wood Volkswagen Noblesville

14701 Tom Wood Way Noblesville, IN 46060 317.853.4552





The Reporter has the largest Facebook community of any news source in Hamilton County!